

30 January 2024 **ASX Release**

QUARTERLY ACTIVITIES REPORT

For the Quarter ended 31 December 2023

HIGHLIGHTS

- Field visit to the Lennon's Find Project near Marble Bar in WA.
- Re-interpretation undertaken of historical geophysics results at Lennon's Find Project. IP survey to be conducted in Q1 2024 to extend the area of the historical survey.
- Planning finalised for maiden drill programme at the Eastern Goldfields Projects. Drilling commenced in January 2024.
- New tenement prospective for gold applied for in Eastern Goldfields.
- Company's cash balance at the 31 December 2023 of \$1.99 million plus investment of \$0.27 million in Godolphin Resources Ltd.

Orange Minerals NL (ASX: OMX) ("Orange Minerals" or "the Company") is pleased to provide shareholders with the following Quarterly Report for the three-month period ended 31 December 2023.

Corporate

At 31 December 2023 Orange had a cash balance of \$1.99 million and an investment in ASX listed Godolphin Resources Limited (ASX: GRL) (Godolphin) valued at \$0.27 million.

During the December 2023 Quarter, Orange had corporate costs to support active exploration work over the tenements. Exploration costs for the quarter included costs related to field work at Lennon's Find and planned drilling for the Majestic/Kurnalpi Projects WA, and costs to maintain all tenements in NSW and WA in good standing.

Orange will actively support and maintain exploration programs that target high value tenements with the potential discovery of significant orebodies in the Lachlan Fold Belt of NSW and the Eastern Goldfields and Pilbara of WA.

On 14 November 2023 Orange appointed Mr Christopher Michael as a Non-executive Director of the company. Mr Michael is an experienced financial and corporate advisor with multiple years' experience specialising in junior and exploration companies. He holds a bachelor of commerce majoring in accounting and finance.

On 14 November 2023, Mr Conrad Karageorge was not re-elected as a director at the Company's Annual General Meeting.





Operational Highlights

Lennon's Find Project (Orange earning 75%)

Summary

In August 2023 a binding term sheet was entered into with Musketeer Mining Ltd, to acquire up to a 75% share in the Lennon's Find Polymetallic Project in the Pilbara, WA. Lennon's Find includes a Mining Lease with an Inferred Mineral Resource of 1.55 Mt at 5.9% zinc, 0.2% Cu, 1.6% Pb, 0.28 g/t Au, and 84g/t Ag (Optiro 2019).

Orange can earn 51% of the Lennon's Find Project (M45/368) by spending A\$500,000 by 31 March 2026 (includes an upfront payment of A\$200,000). Orange must spend a minimum of \$200,000 on exploration at Lennon's Find (including 500 metres of drilling) by 31 January 2025. Orange may earn up to 75% of the Lennon's Find Project by spending an additional A\$500,000 (A\$1.0 million in total) by 31 March 2028.

Significant untested exploration targets exist below and adjacent to the Resource. An historical IP survey has defined a strong untested chargeability anomaly at depth beneath the drill defined Hammerhead zone of mineralisation. Exploration targets at Lennon's Find are advanced and drill ready and thus exploration will focus on testing the strong geophysical anomalies and increasing the Resource Base.

About Lennon's Find

The Lennon's Find Project is located 75km south-east of Marble Bar (Figure 1) in the Pilbara region of WA. Three key prospects have been identified from prior exploration and a mineral resource estimate based on documentation prepared by a Competent Person as defined by the JORC 2012 Code has been delineated of 1.55 Mt at 5.9% zinc, 0.2% Cu, 1.6% Pb, 0.28 g/t Au, and 84g/t Ag (Optiro 2019).

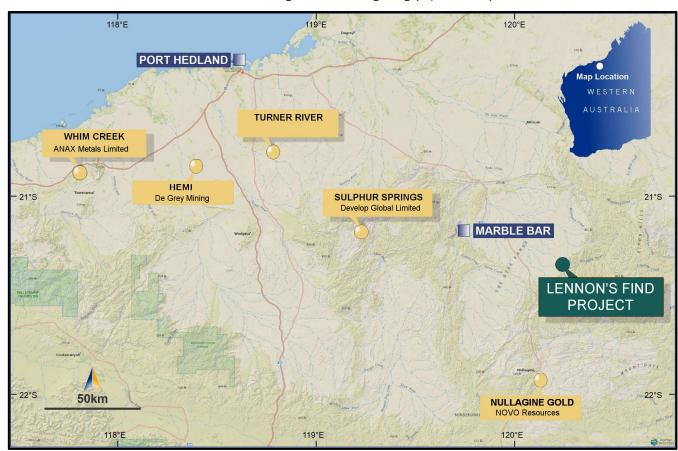


Figure 1 - Location Map of Lennon's Find Project



Geology and Resources

The Lennon's Find project is located in the Archean Marble Bar greenstone belt. The greenstone sequences are comprised of the Warrawoona Group, which consists of felsic schists and calc-silicates that are thought to be of volcaniclastic or sedimentary origin (Duffer Formation), which is overlain by the Apex Basalt. The Warrawoona Group dips to the southeast, and dips below or is faulted against the rocks of the Fortescue Group.

The Lennon's Find deposits consist of stratiform, lenticular bodies hosted by the Duffer Formation. An upper horizon within quartz-muscovite schist, located 10 m to 20 m stratigraphically below the contact of the Apex Basalt, is intensely mineralised and contains the Bronze Whaler, Hammerhead and Tiger deposits (Figure 2).

At surface, mineralisation consists of thin, discontinuous gossan pods and lenses with secondary copper-lead-zinc carbonates. At depth, the upper mineralisation consists of banded massive sulphides, predominantly sphalerite, with chalcopyrite occurring towards the base of the massive-banded mineralisation.

Historical drilling was conducted by several companies from 1969 to 1995. A total of 161 holes were drilled using a variety of drill techniques including Reverse Circulation (RC), open hole percussion (OP) and diamond drilling.

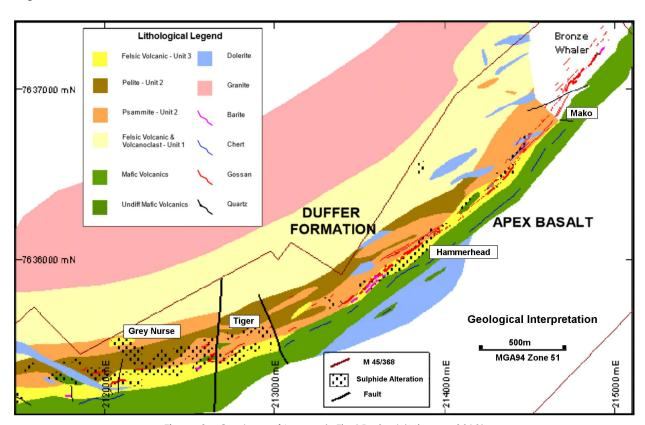


Figure 2 – Geology of Lennon's Find Project (Mincorp 2010)

Optiro completed a Mineral Resource Estimate of the Lennon's Find project with the estimate reported in accordance with the JORC 2004 reporting guidelines. Volcanic Metals Ltd acquired the Lennon' Find project in 2019 and retained Optiro to update the 2011 estimate in accordance with the JORC 2012 guidelines. The total inferred Mineral Resource is reported as 1.55Mt @ 5.9% Zn, 0.2% Cu, 1.6% Pb, 0.3g/t Au and 80g/t Ag (for details see ASX announcement 8th August 2023)



Historical IP Survey

An offset pole-dipole induced polarization survey, orientated NW-SE across the Hammerhead resource, was completed in April 2018 by Resource Potentials Pty Ltd. The survey successfully identified a deep IP chargeability anomaly response positioned down dip and to the SE of the resource (Figure 3).

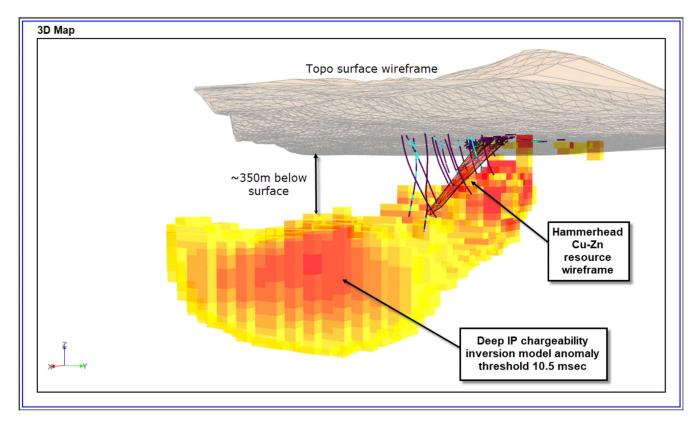


Figure 3 – IP Chargeability – Hammerhead Resource (Resource Potentials 2018)

Work completed at Lennon's Find Project in December Quarter 2023

A field visit was made during the quarter to the Lennon's Find Project, primarily to walk the known resource, to understand Lennon's Find in a regional context, and to gain a detailed understanding of historical work undertaken in order to plan future work programmes and drilling.

Α

t surface, mineralisation consists of thin, discontinuous gossan pods and lenses with secondary copper-leadzinc carbonates. Mineralisation generally consists of sphalerite, chalcopyrite and galena with associated barite and pyrite.

In the field evidence of barite and copper carbonates (pseudo malachite and azurite) were observed in outcrop. It appears the mineralisation is restricted to a narrow zone (~5m wide) which dips moderately (45° to 60°) to the southeast, away from the Mount Edgar Granite Complex.

An independent geophysical consultant conducted a review of the historical Lennons Find geophysical data and reviewed the historical drilling against the IP anomalies. To fully confirm and better define historical anomalies, the consultants have recommended that a new IP survey be commissioned to extend the IP lines over the mineralised zone and to survey a second IP line to the south-west. The IP survey is planned for the first half of 2024, and this survey should clearly define drill targets underneath the existing Resource.



Eastern Goldfields Projects, WA

The Eastern Goldfields Project is located approximately 50km east of Kalgoorlie in the area around the Majestic, Kurnalpi and Mt Monger gold mining centres. The project comprises five granted exploration licences, one granted mining lease and fifty-one granted prospecting licences (collectively the 'WA Project Area'). The tenements have been broken down into two distinct projects, a northern Kurnalpi Project and the southern Majestic Project.

In January 2022, an ultra-fine soil survey was completed at the Kurnalpi Project (E28/2294) to identify follow up targets for drill testing. Assay results received from this soil survey confirmed gold anomalies identified previously by exploration including drilling.

During 2022 and 2023, field visits were undertaken and a number of drill targets identified in the Majestic/Kurnalpi tenements.

Work completed at Majestic/Kurnalpi during December Quarter 2023

A further field visit was made to the Majestic/Kurnalpi tenements in December 2023 to prepare for a maiden drill programme to test key targets on these tenements. The site visit included aboriginal clearance for Phase One drill targets. All approvals were received by the December 2023 quarter end.

An RC program (Figure 4) of approximately 1,000m planned for tenements E 28/2294, P 25/2268, P 26/4415, P25/2410 & E25/591 and commenced on 22 January 2024 (ASX announcement 23 January 2024). The drill holes will target significant gold intercepts in historical drilling, known mineralised structures and prominent outcropping quartz veining with anomalous rock chips (Burton Dam).

<u>E28/2294: (Kurnalpi):</u> covers part of the prospective Kurnalpi goldfield and drilling is planned to test the northern extension of the Avoca Fault, that hosts several gold prospects in adjoining leases.

P25/2268: drilling will test below intercepts in historical holes.

<u>P26/4415(Burton Dam)</u>: in an area previously untested by drilling, the drill programme will test multiple quartz veins associated with NW-SE and NS trending faults, and in an area where rock chip sampling in 2023 returned a number of significant gold results (see ASX announcement 23 April 2023).

At least one RC drill hole is planned to be drilled on <u>P25/2410</u> in an area immediately adjacent to Black Cat Syndicate Ltd (ASX:BC8) Jones Find Discovery of <u>355kt@1.5g/t</u> (BC8 ASX announcement 14th July 2023) and on <u>E25/591</u>. Gold mineralisation in E25/591 is related to quartz carbonate veins and disseminated pyrite in massive granite and is associated with a NS fault interpreted from aeromagnetic imagery.

A minimum 1,000 metre RC programme is planned with assay results expected towards the end of the first quarter 2024.

.



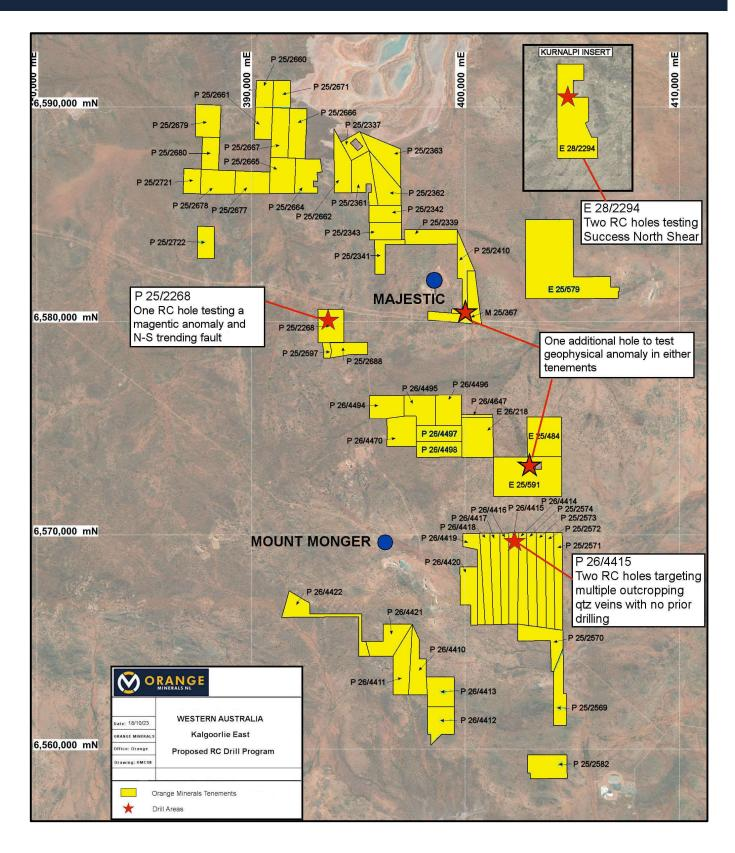


Figure 4 - Kalgoorlie East - RC Drill Program



During the quarter Orange applied for 12 blocks the east of the Burton Dam East area. The tenement is prospective for Archean gold deposits over the eastern margin of the Juglah Dome (Figure 5).

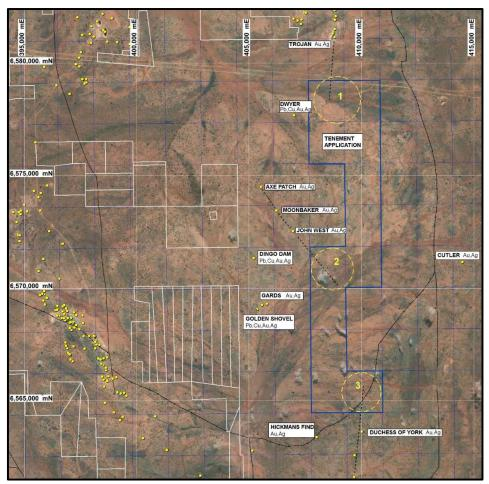


Figure 5 - Tenement application -Burton Dam East

Calarie Project (Orange 51%, earning 70%)

Calarie is a mining lease (ML739) and two exploration licences (EL8555, EL8580) that form a 70% earn-in joint venture with Godolphin Resources Limited (see Figure 6). The project area is located immediately north of Forbes in Central NSW. A maiden Resource was announced at Calarie in the March Quarter 2023.

| Calarie Deposit - Mineral Resource Estimate | | | | | |
|---------------------------------------------|-------------|----------|----------|--|--|
| (Au 0.3 ppm cut-off) | | | | | |
| Classification | Tonnes (Mt) | Au (ppm) | Au (Ozs) | | |
| Inferred | 0.87 | 1.83 | 50,796 | | |

There were no field exploration activities at Calarie during the December 2023 quarter.



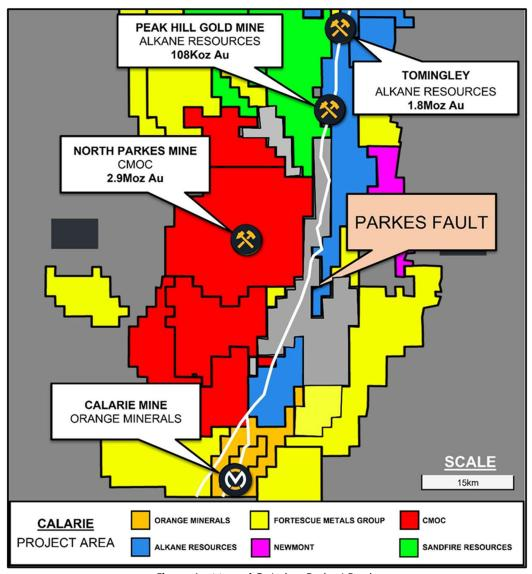


Figure 6 - Map of Calarie - Project Region

Wisemans Creek Project (Orange 100%)

The Wisemans Creek project is located in the south-east of the Company's NSW Project area. The project is comprised of four granted exploration licences including (EL8554) see Figure 7.

The project area is the largest zone of gold anomalism in EL8554 and contains several historical workings. Numerous historical exploration activities have taken place across six main gold bearing areas with associated base metal mineralisation, being Northwest Ridge, Trig Zone, Central West, Central North, Black Bullock and Mount Gossan.

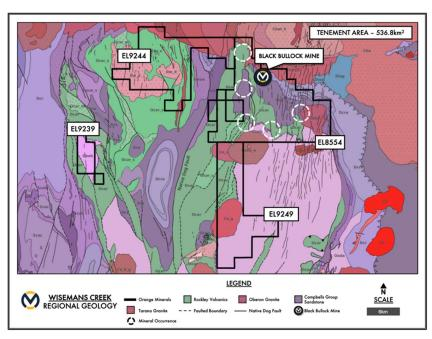


Figure 7 - Map of Wisemans Creek Project

In May 2022 Orange completed an initial diamond drill programme at Wisemans Creek (EL8554) drilling four diamond holes for a total 618 metres. One hole was sited at the Black Bullock Workings and three holes at the nearby Central West Prospect. The drilling tested significant historical holes to validate previous intercepts and test for further extensions of mineralisation. Assay results from this drill programme were received in August 2022 included a significant gold intersection in OWCD004 (24.6m @ 1.30 g/t Au) associated with an extensive quartz breccia zone containing quartz veining and strong sericite/ carbonate alteration (see ASX announcement 28 August 2022).

A phase 2 diamond drill programme at Wisemans Creek Project (Wisemans) in NSW was completed in early May 2023, with four holes drilled for 607.5m. The phase 2 drilling tested two target areas, namely_The Northwest Ridge and Central West areas.

In the September quarter 2023 Orange received assay results from the four Phase 2 diamond drill holes with significant gold assay results received including:

- o 1m @ 0.76 g/t Au & 17.9g/t Ag from 106m in OWCD006
- o 11m @ 0.53 g/t Au & 18.8 g/t Ag from 95m in OWCD007
- o 2m @ 0.94g/t Au & 1.6 g/t Ag from 106 m in OWCD007

There were no field exploration activities at Wiseman's Creek during the December 2023 quarter.

Summary of Exploration Expenditure (ASX Listing Rule 5.3.1)

Pursuant to ASX Listing Rule 5.3.1 the Company advised the cash outflows on its mining exploration activities reported in 1.2(a) of its Appendix 5B for the December 2023 quarter are as follows:

Exploration activities on NSW licences: \$13,944

Exploration activities on WA licences: \$126,293



Mining Production and Development (ASX Listing Rule 5.3.2)

There were no substantive mining production and development activities during the quarter.

Payment to Related Parties (ASX Listing Rule 5.3.5)

The Company advises that payments to related parties included in section 6.1 of the Appendix 5B report relate to Director Fees and Executive Management fees.

Finance and Use of Funds

Pursuant to ASX Listing Rule 5.34, the Company provides a comparison of its actual expenditure to the estimated expenditure as set out in section 4.6 of the Company's Prospectus.

| Activity Description | Funds allocated | Actual to date |
|------------------------|-----------------|----------------|
| Exploration (2 yrs) | \$4,650,000 | \$1,744,302 |
| Administration (2 yrs) | \$850,000 | \$1,223,118 |
| Expenses of the Offer | \$660,000 | \$668,092 |

The mining tenement interests acquired or relinquished during the quarter and their location Not applicable.

This ASX announcement has been authorised for release by the Board of Orange Minerals NL.

-ENDS-

For further information, please contact: David Greenwood

A: Level 2, 7 Havelock Street, West Perth, WA 6005

W: www.orangeminerals.com.au

E: contact@orangeminerals.com.au

T: +61 (08) 6102 2039

About Orange Minerals NL

Orange Resources NL (ASX:OMX) is an exploration company listed on the ASX (ASX: OMX) with 100% controlled Australian-based projects in the Lachlan Fold Belt (LFB) of NSW and Eastern Gold Fields of WA, both world-class mineral provinces. The LFB of NSW hosts major mines including Cadia/Ridgeway, North Parkes and Lake Cowal and the tenements in the Eastern Goldfields of WA are close to the Daisy Milano gold mine and Black Cat Syndicate Kal East Gold Project. The Orange Minerals exploration team plan to rapidly explore its tenement packages with aggressive exploration programmes at its key properties. The company is currently focusing on the Calarie, Wisemans Creek and Majestic/Kurnalpi tenements. An initial RC drill programme was completed at Calarie (1,044 metres) in December 2021, followed by a 1,170 metre diamond programme completed in September 2022. Four diamond drill holes were completed at Wisemans Creek (618 metres) in May 2022 and a follow up programme commenced in April 2023.



Competent Persons Statement

The information in this report that relates to Exploration Targets, Exploration Results, Mineral Resources or Ore Reserves is based on information compiled by Phil Shields, a Competent Person who is a Member of the Australian Institute of Geoscientists. Mr Shields is an employee of Orange Minerals NL and has sufficient experience that is relevant to the style of mineralisation and type of deposit under consideration and to the activity being undertaken to qualify as a Competent Person as defined in the 2012 edition of the Australasian Code for Reporting of Exploration Results, Mineral Resources and Ore Reserves. Mr Shields consents to the inclusion in the report of the matters based on his information in the form and context in which it appears.

Forward Looking Statement

This release includes forward – looking statements which involve a number of risks and uncertainties. These forward-looking statements are expressed in good faith and believed to have a reasonable basis. These statements reflect current expectations, intentions or strategies regarding the future and are based on current assumptions. Should one or more of the uncertainties materialize, or should underlying assumptions prove incorrect, actual results may vary from the expectations, intentions and strategies described in this announcement. No obligation is assumed to update forward looking statements if these beliefs or opinions should change.



| ORANGE MINERALS TENEMENTS NSW | | | | | | |
|-------------------------------|----------------|----------|---------------|------------|-------------|--------------------|
| Region | Project | Tenement | Area (Approx) | Grant Date | Expiry Date | Current Interest |
| Lachlan Fold Belt | Wisemans Creek | EL9244 | 147.19 | 6/08/2021 | 6/08/2024 | 100% |
| Lachlan Fold Belt | Wisemans Creek | EL9249 | 129.87 | 6/08/2021 | 6/08/2024 | 100% |
| Lachlan Fold Belt | Wisemans Creek | EL9239 | 31.75 | 3/08/2021 | 3/08/2024 | 100% |
| Lachlan Fold Belt | Wisemans Creek | EL8554 | 64Units | 4/05/2017 | 4/05/2026 | 100% |
| Lachlan Fold Belt | Calarie | ML739 | 0.53 | 23/05/1979 | 22/05/2031 | 51% earning to 70% |
| Lachlan Fold Belt | Calarie | EL8580 | 12Units | 26/05/2017 | 26/05/2029 | 51% earning to 70% |
| Lachlan Fold Belt | Calarie | EL8555 | 35Units | 5/05/2017 | 5/05/2025 | 51% earning to 70% |
| Lachlan Fold Belt | Copper Hill | EL8632 | 150.07 | 26/07/2017 | 26/07/2026 | 100% |
| Lachlan Fold Belt | Copper Hill | EL8323 | 173.16 | 6/02/2023 | 6/02/2026 | 100% |
| Lachlan Fold Belt | Copper Hill | EL9214 | 207.79 | 7/10/2022 | 7/10/2026 | 100% |
| Lachlan Fold Belt | Copper Hill | EL9560 | 11.40 | 26/04/2023 | 26/04/2026 | 100% |
| Lachlan Fold Belt | Boda | EL9109 | 135.64 | 8/06/2022 | 18/03/2025 | 100% |
| Lachlan Fold Belt | Misc | EL9290 | 119.10 | 6/02/2022 | 6/02/2026 | 100% |
| Lachlan Fold Belt | Misc | EL9032 | 112.55 | 24/01/2021 | 24/01/2025 | 100% |
| Lachlan Fold Belt | Misc | EL9418 | 28.50 | 31/05/2022 | 31/05/2025 | 100% |



| Region | | | ORANGE M | IINERALS TENEW | IFNTS WA | | |
|--------------------------------------------------------------------------------------------------------------------------------------------------------------------------------------------------------------------------------------------------------------------------------------------------------------------------------------------------------------------------------------------------------------------------------------------------------------------------------------------------------------------------------------------------------------------------------------------------------------------------------------------------------------------------------------------------------------------------------------------------------------------------------------------------------------------------------------------------------------------------------------------------------------------------------------------------------------------------------------------------------------------------------------------------------------------------------------------------------------------------------------------------------------------------------------------------------------------------------------------------------------------------------------------------------------------------------------------------------------------------------------------------------------------------------------------------------------------------------------------------------------------------------------------------------------------------------------------------------------------------------------------------------------------------------------------------------------------------------------------------------------------------------------------------------------------------------------------------------------------------------------------------------------------------------------------------------------------------------------------------------------------------------------------------------------------------------------------------------------------------------|--------------------|---------------------------------------|----------|----------------|------------|-------------|-----------------------|
| Eastern Goldfields | Region | Project | | | | Expiry Date | Current Interest |
| Eastern Goldfrields | | · · · · · · · · · · · · · · · · · · · | E25/0484 | | 9/04/2013 | | |
| Eastern Goldfields Majestic P25/2038 158 11/08/2000 10/08/2005 10/08/2005 Eastern Goldfields Majestic P25/2034 558 17/11/2013 31/10/2003 10/08 Murchison E59/2763 558 3/11/2022 27/11/2020 10/08 Eastern Goldfields Majestic P25/2268 186Ha 3/07/2015 12/10/2003 10/08 Eastern Goldfields Majestic P25/2268 186Ha 3/07/2015 12/10/2003 10/08 Eastern Goldfields Majestic P25/2339 169Ha 3/10/5/2016 30/05/2024 10/08 Eastern Goldfields Majestic P25/2339 169Ha 3/10/5/2016 30/05/2024 10/08 Eastern Goldfields Majestic P25/2339 129Ha 6/06/2016 5/06/2016 10/08 Eastern Goldfields Majestic P25/2342 122Ha 7/08/2016 6/09/2024 10/08 Eastern Goldfields Majestic P25/2343 122Ha 6/08/2018 5/06/2036 10/08 Eastern Goldfields Majestic P25/2343 129Ha 7/08/2016 6/09/2024 10/08 Eastern Goldfields Majestic P25/2353 200Ha 13/07/2016 10/07/2024 10/08 Eastern Goldfields Majestic P25/2359 109Ha 3/07/2016 10/07/2024 10/08 Eastern Goldfields Majestic P25/2359 165Ha 8/09/2022 7/09/2026 10/08 Eastern Goldfields Majestic P25/2359 165Ha 8/09/2022 7/09/2026 10/08 Eastern Goldfields Majestic P25/2359 150Ha 8/09/2022 7/09/2026 10/08 Eastern Goldfields Majestic P25/2359 194Ha 8/09/2022 7/09/2026 10/08 Eastern Goldfields Majestic P25/2359 194Ha 8/09/2022 7/09/2026 10/08 Eastern Goldfields Majestic P25/2359 194Ha 8/09/2022 7/09/2026 10/08 Eastern Goldfields Majestic P25/2359 10/08 10/08/2027 7/08/2026 10/08 Eastern Goldfields Majestic P25/2579 194Ha 8/09/2022 7/09/2026 10/08 Eastern Goldfields Majestic P25/2579 194Ha 8/09 | Eastern Goldfields | Majestic | E25/0579 | 5SB | 7/06/2019 | 6/06/2024 | 100% |
| Eastern Goldfields | | Majestic | E25/0591 | 2SB | 17/07/2020 | 16/07/2025 | |
| Eastern Goldrieds | | • | • | | | | |
| Eastern Goldfields Majestic P25/2363 P38 3/11/2022 2/11/2022 100% P3814 | | • | | | | | |
| Eastern Goldfields Majestic P.25/2337 81Ha 6/05/2016 5/05/2024 100% Eastern Goldfields Majestic P.25/2331 129Ha 7/09/2016 6/09/2024 100% Eastern Goldfields Majestic P.25/2341 129Ha 7/09/2016 6/09/2024 100% Eastern Goldfields Majestic P.25/2342 122Ha 6/06/2018 5/06/2026 100% Eastern Goldfields Majestic P.25/2342 122Ha 6/06/2018 5/06/2026 100% Eastern Goldfields Majestic P.25/2342 122Ha 6/06/2018 5/06/2026 100% Eastern Goldfields Majestic P.25/2362 199Ha 14/11/2017 13/11/2025 100% Eastern Goldfields Majestic P.25/2362 199Ha 14/11/2017 13/11/2025 100% Eastern Goldfields Majestic P.25/2362 199Ha 13/07/2016 12/07/2004 100% Eastern Goldfields Majestic P.25/2363 109Ha 13/07/2016 12/07/2004 100% Eastern Goldfields Majestic P.25/2369 155Ha 3/06/2012 7/09/2026 100% Eastern Goldfields Majestic P.25/2579 159Ha 3/06/2012 7/09/2026 100% Eastern Goldfields Majestic P.25/2579 159Ha 3/06/2012 7/09/2026 100% Eastern Goldfields Majestic P.25/2579 159Ha 2/06/2021 98/01/2017 100% Eastern Goldfields Majestic P.25/2571 175Ha 2/01/2019 28/01/2017 100% Eastern Goldfields Majestic P.25/2573 191Ha 2/07/2019 28/01/2017 100% Eastern Goldfields Majestic P.25/2573 191Ha 2/07/2019 28/01/2017 100% Eastern Goldfields Majestic P.25/2578 120 100% Eastern Goldfields Majestic P.25/2560 100Ha 8/08/2012 7/08/2026 100% Eastern Goldfields Majestic P.25/2661 100Ha 8/08/2012 7/08/2026 100% Eastern Goldfields Majestic P.25/2661 100Ha 8/08/2012 7/08/2026 100% Eastern Goldfields Majestic P.25/2661 118Ha 8/08/2012 7/ | | | | | | | |
| Eastern Goldfields Majestic P.55/2268 18694 3/07/2015 2/07/2023 100% Eastern Goldfields Majestic P.55/2339 81Ha 0/05/2016 5/05/2024 100% Eastern Goldfields Majestic P.55/2339 169Ha 31/05/2016 5/05/2024 100% Eastern Goldfields Majestic P.55/2341 122Ha 7/09/2016 6/09/2024 100% Eastern Goldfields Majestic P.55/2342 122Ha 7/09/2016 6/09/2024 100% Eastern Goldfields Majestic P.55/2342 122Ha 6/06/2018 5/06/2026 100% Eastern Goldfields Majestic P.55/2342 122Ha 6/06/2018 5/06/2026 100% Eastern Goldfields Majestic P.55/2342 127Ha 1/11/2017 3/11/20075 100% Eastern Goldfields Majestic P.55/2363 200Ha 13/07/2016 12/07/2024 100% Eastern Goldfields Majestic P.55/2363 200Ha 13/07/2016 12/07/2024 100% Eastern Goldfields Majestic P.55/2363 200Ha 13/07/2016 12/07/2024 100% Eastern Goldfields Majestic P.55/2369 165Ha 8/09/2022 7/09/2026 100% Eastern Goldfields Majestic P.55/2370 194Ha 8/09/2022 7/09/2026 100% Eastern Goldfields Majestic P.55/2577 175Ha 8/09/2022 7/09/2026 100% Eastern Goldfields Majestic P.55/2577 175Ha 8/09/2022 7/09/2026 100% Eastern Goldfields Majestic P.55/2577 175Ha 8/09/2022 7/09/2026 100% Eastern Goldfields Majestic P.55/2573 188Ha 29/01/2019 28/01/20027 100% Eastern Goldfields Majestic P.55/2573 188Ha 29/01/2019 28/01/20027 100% Eastern Goldfields Majestic P.55/2578 200Ha 9/07/2019 8/07/2027 100% Eastern Goldfields Majestic P.55/2586 100Ha 9/07/2019 8/07/2027 100% Eastern Goldfields Majestic P.55/2586 100Ha 8/08/2022 7/08/2026 100% Eastern Goldfields Majestic P.55/2586 100Ha 8/08/2022 7/08/2026 100% Eastern Goldfields Majestic P.55/2586 100Ha 8/08/2022 7/08/2026 100% Eastern Goldfields Majestic P.55/2586 190Ha 8/08/2022 7/08/2026 100% Eastern Goldfields Majestic P.55/2586 190Ha 8/08/2022 7/08/2026 100% Eastern Goldfields Majestic P.55/2666 188Ha 8/08/2022 7/08/2026 100% Eastern Goldfields Majestic P.55 | | | - | | | | |
| Eastern Goldfields Majestic P.25/2337 8.1Ha 6/05/2016 5/05/2024 100% Eastern Goldfields Majestic P.25/2341 129Ha 7/09/2016 6/09/2024 100% Eastern Goldfields Majestic P.25/2341 129Ha 7/09/2016 6/09/2024 100% Eastern Goldfields Majestic P.25/2342 122Ha 7/09/2016 6/09/2024 100% Eastern Goldfields Majestic P.25/2343 122Ha 7/09/2016 6/09/2024 100% Eastern Goldfields Majestic P.25/2343 122Ha 6/06/2018 5/06/2026 100% Eastern Goldfields Majestic P.25/2343 122Ha 6/06/2018 17/07/2024 100% Eastern Goldfields Majestic P.25/2361 199Ha 28/07/2016 12/07/2024 100% Eastern Goldfields Majestic P.25/2362 199Ha 28/07/2016 12/07/2024 100% Eastern Goldfields Majestic P.25/2363 200Ha 13/07/2016 12/07/2024 100% Eastern Goldfields Majestic P.25/2363 200Ha 13/07/2016 12/07/2024 100% Eastern Goldfields Majestic P.25/2369 165Ha 8/09/2022 7/09/2026 100% Eastern Goldfields Majestic P.25/2570 199Ha 8/09/2022 7/09/2026 100% Eastern Goldfields Majestic P.25/2573 199Ha 8/09/2022 7/09/2026 100% Eastern Goldfields Majestic P.25/2573 199Ha 29/01/2019 28/01/2007 100% Eastern Goldfields Majestic P.25/2582 200Ha 9/07/2019 8/07/2019 100% Eastern Goldfields Majestic P.25/2582 100Ha 18/08/2022 7/08/2026 100% Eastern Goldfields Majestic P.25/2586 100Ha 8/08/2022 7/08/2026 100% Eastern Goldfields Majestic P.25/2660 100Ha 8/08/2022 7/08/2026 100% Eastern Goldfields Majestic P.25/2661 129Ha 8/08/2022 7/08/2026 100% Eastern Goldfields Majestic P.25/2661 129Ha 8/08/2022 7/08/2026 100% Eastern Goldfields Majestic P.25/2663 190Ha 8/08/2022 7/08/2026 100% Eastern Goldfields Majestic P.25/2660 190Ha 8/08/2022 7/08/2026 100% Eastern Goldfields Majestic P.25/2660 190Ha 8/08/2022 7/08/2026 100% Eastern Goldfields Majestic P.25/2661 190Ha 8/08/2022 7/08/2026 100% Eastern Goldfields Majest | | · · | · | | | | |
| Eastern Goldfields Majestic P25/2341 1294a / 7/09/2016 6/09/2024 100% Eastern Goldfields Majestic P25/2343 1224a 6/06/2018 5/06/2026 100% Eastern Goldfields Majestic P25/2343 1224a 6/06/2018 5/06/2026 100% Eastern Goldfields Majestic P25/2362 1994a 220/72016 12/07/2024 100% Eastern Goldfields Majestic P25/2362 1994a 220/72016 12/07/2024 100% Eastern Goldfields Majestic P25/2363 2004a 13/07/2016 12/07/2024 100% Eastern Goldfields Majestic P25/2363 2004a 13/07/2016 12/07/2024 100% Eastern Goldfields Majestic P25/2363 2004a 13/07/2016 12/07/2024 100% Eastern Goldfields Majestic P25/2369 1044ra 8/06/2022 7/09/2026 100% Eastern Goldfields Majestic P25/2569 1944ra 8/06/2022 7/09/2026 100% Eastern Goldfields Majestic P25/2570 1944ra 8/06/2022 7/09/2026 100% Eastern Goldfields Majestic P25/2571 1754a 29/01/2019 28/01/2027 100% Eastern Goldfields Majestic P25/2573 1914a 29/01/2019 28/01/2027 100% Eastern Goldfields Majestic P25/2576 1884a 8/06/2022 7/09/2026 100% Eastern Goldfields Majestic P25/2560 1004a 8/06/2021 100/30/2027 100% Eastern Goldfields Majestic P25/2560 1004a 8/06/2022 7/08/2026 100% Eastern Goldfields Majestic P25/2560 1004a 8/08/2022 7/08/2026 100% Eastern Goldfields Majestic P25/2661 1964a 8/08/2022 7/08/2026 100% Eastern Goldfields Majestic P25/2663 1904a 8/08/2022 7/08/2026 100% Eastern Goldfields Majestic P25/2663 1904a 8/08/2022 7/08/2026 100% Eastern Goldfields Majestic P25/2666 1904a 8/08/2022 7/08/2026 100% Eastern Goldfields Majestic P25/2666 1904a 8/08/2022 7/08/2026 100% Eastern Goldfields Majestic P25/2667 1874a 8/08/2 | | · · | - | | | | |
| Eastern Goldfields Majestic P25/2343 122Ha | Eastern Goldfields | Majestic | P25/2339 | 169Ha | 31/05/2016 | 30/05/2024 | 100% |
| Eastern Goldfields Majestic P25/2361 197Ha 14/11/2017 13/11/2025 100% Eastern Goldfields Majestic P25/2362 199Ha 28/07/2016 27/07/2024 100% Eastern Goldfields Majestic P25/2362 199Ha 28/07/2016 27/07/2024 100% Eastern Goldfields Majestic P25/2363 200Ha 13/07/2016 12/07/2024 100% Eastern Goldfields Majestic P25/2361 14/7Ha 3/04/2017 2/04/2025 100% Eastern Goldfields Majestic P25/25721 14/7Ha 3/04/2017 2/04/2025 100% Eastern Goldfields Majestic P25/25720 199Ha 8/09/2022 7/09/2026 100% Eastern Goldfields Majestic P25/25721 197Ha 8/09/2022 7/09/2026 100% Eastern Goldfields Majestic P25/2573 191Ha 29/01/2019 28/01/2027 100% Eastern Goldfields Majestic P25/2582 200Ha 19/01/2019 28/01/2027 100% Eastern Goldfields Majestic P25/2582 200Ha 9/01/2019 28/01/2027 100% Eastern Goldfields Majestic P25/2582 200Ha 9/01/2019 18/01/2027 100% Eastern Goldfields Majestic P25/2661 100Ha 8/08/2022 7/08/2026 100% Eastern Goldfields Majestic P25/2661 100Ha 8/08/2022 7/08/2026 100% Eastern Goldfields Majestic P25/2661 121Ha 8/08/2022 7/08/2026 100% Eastern Goldfields Majestic P25/2666 121Ha 8/08/2022 7/08/2026 100% Eastern Goldfields Majestic P25/2666 198Ha 8/08/2022 7/08/2026 100% Eastern Goldfields Majestic P25/2666 188Ha 8/08/2022 7/08/2026 100% Eastern Goldfields Majestic P25/2666 188Ha 8/08/2022 7/08/2026 100% Eastern Goldfields Majestic P25/2666 188Ha 8/08/2022 7/08/2026 100% Eastern Goldfields Majestic P25/2667 187Ha 8/08/2022 7/08/2026 100% Eastern Goldfields Majestic P25/2668 188Ha 8/08/2022 7/08/2026 100% Eastern Goldfields Majestic P25/2689 199Ha 8/08/2022 7/08/2026 100% Eastern Goldfields Majestic P25/2469 188Ha 8/08/2 | Eastern Goldfields | Majestic | P25/2341 | 129Ha | 7/09/2016 | 6/09/2024 | 100% |
| Eastern Goldfields | | • | | | | | |
| Eastern Goldfields | | • | - | | | | |
| Eastern Goldfields | | • | - | | | | |
| Eastern Goldfields Majestic P25/2410 147Ha 3/04/2017 2/04/2025 100% Eastern Goldfields Majestic P25/2570 194Ha 8/09/2022 7/09/2026 100% Eastern Goldfields Majestic P25/2570 194Ha 8/09/2022 7/09/2026 100% Eastern Goldfields Majestic P25/2571 175Ha 29/01/2019 28/01/2027 100% Eastern Goldfields Majestic P25/2571 175Ha 29/01/2019 28/01/2027 100% Eastern Goldfields Majestic P25/2573 191Ha 29/01/2019 28/01/2027 100% Eastern Goldfields Majestic P25/2573 191Ha 29/01/2019 28/01/2027 100% Eastern Goldfields Majestic P25/2581 200Ha 9/07/2019 18/01/2027 100% Eastern Goldfields Majestic P25/2582 200Ha 9/07/2019 8/07/2027 100% Eastern Goldfields Majestic P25/2582 200Ha 9/07/2019 8/07/2027 100% Eastern Goldfields Majestic P25/2580 121Ha 8/08/2022 7/08/2026 100% Eastern Goldfields Majestic P25/2660 100Ha 8/08/2022 7/08/2026 100% Eastern Goldfields Majestic P25/2661 121Ha 8/08/2022 7/08/2026 100% Eastern Goldfields Majestic P25/2661 121Ha 8/08/2022 7/08/2026 100% Eastern Goldfields Majestic P25/2663 190Ha 8/08/2022 7/08/2026 100% Eastern Goldfields Majestic P25/2663 190Ha 8/08/2022 7/08/2026 100% Eastern Goldfields Majestic P25/2666 182Ha 8/08/2022 7/08/2026 100% Eastern Goldfields Majestic P25/2666 182Ha 8/08/2022 7/08/2026 100% Eastern Goldfields Majestic P25/2666 188Ha 8/08/2022 7/08/2026 100% Eastern Goldfields Majestic P25/2666 188Ha 8/08/2022 7/08/2026 100% Eastern Goldfields Majestic P25/2666 188Ha 8/08/2022 7/08/2026 100% Eastern Goldfields Majestic P25/2667 110Ha 8/08/2022 7/08/2026 100% Eastern Goldfields Majestic P25/2671 10Ha 8/08/2022 7/08/2026 100% Eastern Goldfields Majestic P25/2671 10Ha 8/08/2022 7/08/2026 100% Eastern Goldfields Majestic P25/2671 10Ha 8/08/2022 7/08/2026 100% Eastern Goldfields Majestic P25/2679 177Ha 8/08/2022 7/08/2026 100% Eastern Goldfields Majestic P25/2679 177Ha 8/08/2022 7/08/2026 100% Eastern Goldfields Majestic P25/2471 19Ha 19/02/2019 6/02/2027 100% Eastern Goldfields Majestic P25/2411 186Ha 7/02/2019 6/02/2027 100% Eastern Goldfields Majestic P26/4411 186Ha 7/02/2019 6/02/2027 100% | | • | | | | | |
| Eastern Goldfields | | · | - | | | | |
| Eastern Goldfields Majestic P25/2570 1944ha 8/09/2022 7/09/2026 100% | | | - | | | | |
| Eastern Goldfields Majestic P25/2573 191Ha 29/01/2019 28/01/2027 100% Eastern Goldfields Majestic P25/2573 191Ha 29/01/2019 28/01/2027 100% Eastern Goldfields Majestic P25/2574 188Ha 29/01/2019 28/01/2027 100% Eastern Goldfields Majestic P25/2582 200Ha 9/07/2019 8/07/2027 100% Eastern Goldfields Majestic P25/2587 26Ha 15/03/2019 14/03/2027 100% Eastern Goldfields Majestic P25/2560 100Ha 8/08/2022 7/08/2026 100% Eastern Goldfields Majestic P25/2661 121Ha 8/08/2022 7/08/2026 100% Eastern Goldfields Majestic P25/2662 182Ha 8/08/2022 7/08/2026 100% Eastern Goldfields Majestic P25/2662 182Ha 8/08/2022 7/08/2026 100% Eastern Goldfields Majestic P25/2663 190Ha 8/08/2022 7/08/2026 100% Eastern Goldfields Majestic P25/2663 190Ha 8/08/2022 7/08/2026 100% Eastern Goldfields Majestic P25/2666 188Ha 8/08/2022 7/08/2026 100% Eastern Goldfields Majestic P25/2666 188Ha 8/08/2022 7/08/2026 100% Eastern Goldfields Majestic P25/2666 188Ha 8/08/2022 7/08/2026 100% Eastern Goldfields Majestic P25/2667 187Ha 8/08/2022 7/08/2026 100% Eastern Goldfields Majestic P25/2667 187Ha 8/08/2022 7/08/2026 100% Eastern Goldfields Majestic P25/2667 105Ha 8/08/2022 7/08/2026 100% Eastern Goldfields Majestic P25/2678 182Ha 8/08/2022 7/08/2026 100% Eastern Goldfields Majestic P25/2679 177Ha 8/08/2022 7/08/2026 100% Eastern Goldfields Majestic P25/2679 177Ha 8/08/2022 7/08/2026 100% Eastern Goldfields Majestic P25/2688 109Ha 13/04/2021 12/03/2025 100% Eastern Goldfields Majestic P25/2689 109Ha 13/04/2021 12/03/2025 100% Eastern Goldfields Majestic P25/2721 93Ha 5/08/2022 4/08/2026 100% Eastern Goldfields Majestic P25/2721 193Ha 5/08/2022 4/08/2026 100% Eastern Goldfields Majestic P26/4412 173Ha 7/02/2019 6/02/2027 100% Eastern Goldfields Majestic P26/4412 173Ha 7/02/2019 6/02/2027 100% Eastern Goldfields Majestic P26/4412 173Ha 7/02/2019 6/02/2027 100% Eastern Goldfields Majestic P26/4412 138Ha 7/02/2019 6/02/2027 100% Eastern Goldfields Majestic P26/4418 188Ha 7/02/2019 6/02/2027 100% Eastern Goldfields Majestic P26/4419 188Ha 3/09/2022 7/09/2026 1 | Eastern Goldfields | • | - | 194Ha | | | 100% |
| Eastern Goldfields Majestic P25/2573 191Ha 29/01/2019 28/01/2027 100% Eastern Goldfields Majestic P25/2582 200Ha 90/70219 80/70207 100% Eastern Goldfields Majestic P25/2582 200Ha 90/70219 80/70207 100% Eastern Goldfields Majestic P25/2589 200Ha 90/70219 80/70207 100% Eastern Goldfields Majestic P25/25660 100Ha 8/08/2022 7/08/2026 100% Eastern Goldfields Majestic P25/2660 100Ha 8/08/2022 7/08/2026 100% Eastern Goldfields Majestic P25/2661 121Ha 8/08/2022 7/08/2026 100% Eastern Goldfields Majestic P25/2663 190Ha 8/08/2022 7/08/2026 100% Eastern Goldfields Majestic P25/2663 190Ha 8/08/2022 7/08/2026 100% Eastern Goldfields Majestic P25/2664 175Ha 8/08/2022 7/08/2026 100% Eastern Goldfields Majestic P25/2665 196Ha 8/08/2022 7/08/2026 100% Eastern Goldfields Majestic P25/2666 188Ha 8/08/2022 7/08/2026 100% Eastern Goldfields Majestic P25/2666 188Ha 8/08/2022 7/08/2026 100% Eastern Goldfields Majestic P25/2666 188Ha 8/08/2022 7/08/2026 100% Eastern Goldfields Majestic P25/2667 187Ha 8/08/2022 7/08/2026 100% Eastern Goldfields Majestic P25/2667 187Ha 8/08/2022 7/08/2026 100% Eastern Goldfields Majestic P25/2677 170Ha 24/03/2012 13/03/2025 100% Eastern Goldfields Majestic P25/2679 177Ha 8/08/2022 7/08/2026 100% Eastern Goldfields Majestic P25/2721 93Ha 5/08/2022 4/08/2025 100% Eastern Goldfields Majestic P26/4411 184Ha 7/02/2019 6/02/2027 100% Eastern Goldfields Majestic P26/4411 184Ha 7/02/2019 6/02/2027 100% Eastern Goldfields Majestic P26/4411 184Ha 7/02/2019 6/02/2027 100% Eastern Goldfields Majestic P26/4414 184Ha 7/02/2019 6/02/2027 100% Eastern Goldfields Majestic P26/4419 184Ha 7/02/2019 6/02/2027 100% Eastern Goldfields Majestic P26/4419 184Ha 8/09/2022 7/09/2026 100% Eastern | Eastern Goldfields | Majestic | P25/2571 | 175Ha | 29/01/2019 | 28/01/2027 | 100% |
| Eastern Goldfields Majestic P25/2574 188Ha 29/01/2019 28/01/2027 100% Eastern Goldfields Majestic P25/2582 200Ha 9/07/2019 8/07/2027 100% Eastern Goldfields Majestic P25/2597 26Ha 15/03/2019 14/03/2027 100% Eastern Goldfields Majestic P25/2660 100Ha 8/08/2022 7/08/2026 100% Eastern Goldfields Majestic P25/2661 121Ha 8/08/2022 7/08/2026 100% Eastern Goldfields Majestic P25/2662 182Ha 8/08/2022 7/08/2026 100% Eastern Goldfields Majestic P25/2662 182Ha 8/08/2022 7/08/2026 100% Eastern Goldfields Majestic P25/2664 175Ha 8/08/2022 7/08/2026 100% Eastern Goldfields Majestic P25/2665 196Ha 8/08/2022 7/08/2026 100% Eastern Goldfields Majestic P25/2665 196Ha 8/08/2022 7/08/2026 100% Eastern Goldfields Majestic P25/2666 188Ha 8/08/2022 7/08/2026 100% Eastern Goldfields Majestic P25/2667 187Ha 8/08/2022 7/08/2026 100% Eastern Goldfields Majestic P25/2667 187Ha 8/08/2022 7/08/2026 100% Eastern Goldfields Majestic P25/2667 187Ha 8/08/2022 7/08/2026 100% Eastern Goldfields Majestic P25/2678 182Ha 8/08/2022 7/08/2026 100% Eastern Goldfields Majestic P25/2688 109Ha 13/04/2021 12/03/2025 100% Eastern Goldfields Majestic P25/2688 109Ha 13/04/2021 12/03/2025 100% Eastern Goldfields Majestic P25/2688 109Ha 13/04/2021 12/03/2025 100% Eastern Goldfields Majestic P25/2722 121Ha 5/08/2021 4/08/2026 100% Eastern Goldfields Majestic P25/2722 121Ha 5/08/2021 4/08/2026 100% Eastern Goldfields Majestic P26/4410 188Ha 7/02/2019 6/02/2027 100% Eastern Goldfields Majestic P26/4410 188Ha 7/02/2019 6/02/2027 100% Eastern Goldfields Majestic P26/4411 1200Ha 7/02/2019 6/02/2027 100% Eastern Goldfields Majestic P26/4412 173Ha 8/08/2022 7/08/2026 100% Eastern Goldfields Majestic P26/4419 189Ha 8/09/2022 7/09/2026 100% Eastern Goldfields Majestic P26/4419 189Ha 8/09/2022 7/09/2026 100% Eastern Goldfields Majestic P26/4419 189Ha 8/09/2022 7/09/2026 1 | Eastern Goldfields | Majestic | P25/2572 | 175Ha | 29/01/2019 | 28/01/2027 | 100% |
| Eastern Goldfields Majestic P25/2582 200Ha 9/07/2019 8/07/2027 100% Eastern Goldfields Majestic P25/2597 26Ha 15/03/2019 14/03/2027 100% Eastern Goldfields Majestic P25/2660 100Ha 8/08/2022 7/08/2026 100% Eastern Goldfields Majestic P25/2661 121Ha 8/08/2022 7/08/2026 100% Eastern Goldfields Majestic P25/2663 190Ha 8/08/2022 7/08/2026 100% Eastern Goldfields Majestic P25/2665 196Ha 8/08/2022 7/08/2026 100% Eastern Goldfields Majestic P25/26665 196Ha 8/08/2022 7/08/2026 100% Eastern Goldfields Majestic P25/2667 187Ha 8/08/2022 7/08/2026 100% Eastern Goldfields Majestic P25/2667 187Ha 8/08/2022 7/08/2026 100% Eastern Goldfields Majestic P25/2677 170Ha 24/03/2021 12/03/2025 | | • | | | | | |
| Eastern Goldfields Majestic P25/2597 26Ha 15/03/2019 14/03/2027 100% Eastern Goldfields Majestic P25/2660 100Ha 8/08/2022 7/08/2026 100% Eastern Goldfields Majestic P25/2661 121Ha 8/08/2022 7/09/2026 100% Eastern Goldfields Majestic P25/2662 182Ha 8/08/2022 7/09/2026 100% Eastern Goldfields Majestic P25/2663 190Ha 8/08/2022 7/09/2026 100% Eastern Goldfields Majestic P25/2664 182Ha 8/08/2022 7/08/2026 100% Eastern Goldfields Majestic P25/2666 188Ha 8/08/2022 7/08/2026 100% Eastern Goldfields Majestic P25/2666 188Ha 8/08/2022 7/08/2026 100% Eastern Goldfields Majestic P25/2666 188Ha 8/08/2022 7/08/2026 100% Eastern Goldfields Majestic P25/2667 195Ha 8/08/2022 7/08/2026 100% Eastern Goldfields Majestic P25/2667 105Ha 8/08/2022 7/08/2026 100% Eastern Goldfields Majestic P25/2667 105Ha 8/08/2022 7/08/2026 100% Eastern Goldfields Majestic P25/2677 170Ha 24/03/2021 23/03/2025 100% Eastern Goldfields Majestic P25/2677 170Ha 24/03/2021 23/03/2025 100% Eastern Goldfields Majestic P25/2680 122Ha 22/03/2021 12/03/2025 100% Eastern Goldfields Majestic P25/2680 122Ha 22/03/2021 12/03/2025 100% Eastern Goldfields Majestic P25/2680 122Ha 22/03/2021 12/04/2025 100% Eastern Goldfields Majestic P25/2680 122Ha 22/03/2021 12/04/2025 100% Eastern Goldfields Majestic P25/2722 12Ha 5/08/2022 4/08/2026 100% Eastern Goldfields Majestic P25/2722 12Ha 5/08/2022 4/08/2026 100% Eastern Goldfields Majestic P26/4411 200Ha 7/02/2019 6/02/2027 100% Eastern Goldfields Majestic P26/4411 1200Ha 7/02/2019 6/02/2027 100% Eastern Goldfields Majestic P26/4411 177Ha 7/02/2019 6/02/2027 100% Eastern Goldfields Majestic P26/4411 130Ha 7/02/2019 6/02/2027 100% Eastern Goldfields Majestic P26/4411 130Ha 7/02/2019 6/02/2027 100% Eastern Goldfields Majestic P26/4418 184Ha 7/02/2019 6/02/2027 100% Eastern Goldfields Majestic P26/4418 184Ha 7/02/2019 6/02/2027 100% Eastern Goldfields Majestic P26/4419 138Ha 7/02/2019 6/02/2027 100% Eastern Goldfields Majestic P26/4419 138Ha 8/09/2022 7/09/2026 100% Eastern Goldfields Majestic P26/4419 138Ha 8/09/2022 7/09/2026 | | • | | | | | |
| Eastern Goldfields Majestic P25/2660 100Ha 8/08/2022 7/08/2026 100% Eastern Goldfields Majestic P25/2661 121Ha 8/08/2022 7/08/2026 100% Eastern Goldfields Majestic P25/2663 190Ha 8/08/2022 7/08/2026 100% Eastern Goldfields Majestic P25/2663 190Ha 8/08/2022 7/08/2026 100% Eastern Goldfields Majestic P25/2663 190Ha 8/08/2022 7/08/2026 100% Eastern Goldfields Majestic P25/2664 175Ha 8/08/2022 7/08/2026 100% Eastern Goldfields Majestic P25/2666 188Ha 8/08/2022 7/08/2026 100% Eastern Goldfields Majestic P25/2666 188Ha 8/08/2022 7/08/2026 100% Eastern Goldfields Majestic P25/2667 187Ha 8/08/2022 7/08/2026 100% Eastern Goldfields Majestic P25/2677 170Ha 8/08/2022 7/08/2026 100% Eastern Goldfields Majestic P25/2677 170Ha 24/03/2021 23/03/2025 100% Eastern Goldfields Majestic P25/2677 170Ha 24/03/2021 23/03/2025 100% Eastern Goldfields Majestic P25/2679 177Ha 8/08/2022 7/08/2026 100% Eastern Goldfields Majestic P25/2679 177Ha 8/08/2022 7/08/2026 100% Eastern Goldfields Majestic P25/2680 122Ha 22/03/2021 21/03/2025 100% Eastern Goldfields Majestic P25/2680 122Ha 22/03/2021 21/03/2025 100% Eastern Goldfields Majestic P25/2721 93Ha 5/08/2022 4/08/2026 100% Eastern Goldfields Majestic P25/2721 93Ha 5/08/2022 4/08/2026 100% Eastern Goldfields Majestic P26/4410 184Ha 7/02/2019 6/02/2027 100% Eastern Goldfields Majestic P26/4411 200Ha 7/02/2019 6/02/2027 100% Eastern Goldfields Majestic P26/4411 200Ha 7/02/2019 6/02/2027 100% Eastern Goldfields Majestic P26/4413 177Ha 7/02/2019 6/02/2027 100% Eastern Goldfields Majestic P26/4419 186Ha 7/02/2019 6/02/2027 100% Eastern Goldfields Majestic P26/4419 146Ha 8/09/2022 7/09/2026 100% Eastern Goldfields Majestic P26/4419 146Ha 8/09/2022 7/09/2026 100% Eastern Goldfields Majestic P26/4419 146Ha 8/09/2022 7/09/2026 100% | | - | • | | | | |
| Eastern Goldfields Majestic P25/2661 121Ha 8/08/2022 7/08/2026 100% Eastern Goldfields Majestic P25/2662 182Ha 8/08/2022 7/09/2026 100% Eastern Goldfields Majestic P25/2664 175Ha 8/08/2022 7/08/2026 100% Eastern Goldfields Majestic P25/2664 175Ha 8/08/2022 7/08/2026 100% Eastern Goldfields Majestic P25/2665 196Ha 8/08/2022 7/08/2026 100% Eastern Goldfields Majestic P25/2666 188Ha 8/08/2022 7/08/2026 100% Eastern Goldfields Majestic P25/2667 187Ha 8/08/2022 7/08/2026 100% Eastern Goldfields Majestic P25/2667 187Ha 8/08/2022 7/08/2026 100% Eastern Goldfields Majestic P25/2667 187Ha 8/08/2022 7/08/2026 100% Eastern Goldfields Majestic P25/2677 105Ha 8/08/2022 7/08/2026 100% Eastern Goldfields Majestic P25/2678 182Ha 8/08/2022 7/08/2026 100% Eastern Goldfields Majestic P25/2678 182Ha 8/08/2022 7/08/2026 100% Eastern Goldfields Majestic P25/2678 182Ha 8/08/2022 7/08/2026 100% Eastern Goldfields Majestic P25/2678 122Ha 2/20/2020 120/3/2021 5100% Eastern Goldfields Majestic P25/2688 109Ha 13/04/2021 12/04/2025 100% transfer pending Eastern Goldfields Majestic P25/2688 109Ha 13/04/2021 12/04/2025 100% transfer pending Eastern Goldfields Majestic P25/2722 12Ha 5/08/2022 4/08/2026 100% Eastern Goldfields Majestic P25/2722 12Ha 5/08/2020 4/08/2026 100% Eastern Goldfields Majestic P26/4410 184Ha 7/02/2019 6/02/2027 100% Eastern Goldfields Majestic P26/4411 200Ha 7/02/2019 6/02/2027 100% Eastern Goldfields Majestic P26/4413 177Ha 7/02/2019 6/02/2027 100% Eastern Goldfields Majestic P26/4413 177Ha 7/02/2019 6/02/2027 100% Eastern Goldfields Majestic P26/4414 186Ha 7/02/2019 6/02/2027 100% Eastern Goldfields Majestic P26/4416 168Ha 7/02/2019 6/02/2027 100% Eastern Goldfields Majestic P26/4417 178Ha 8/09/2022 7/09/2026 100% Eastern Goldfields Majestic P26/4419 146Ha 8/09/2022 7/09/2026 100% Eastern Goldfields Majestic P26/4419 | | • | | | | | |
| Eastern Goldfields Majestic P25/2662 182Ha 8/08/2022 7/09/2026 100% Eastern Goldfields Majestic P25/2663 190Ha 8/08/2022 7/08/2026 100% Eastern Goldfields Majestic P25/2665 196Ha 8/08/2022 7/08/2026 100% Eastern Goldfields Majestic P25/2665 196Ha 8/08/2022 7/08/2026 100% Eastern Goldfields Majestic P25/2666 188Ha 8/08/2022 7/08/2026 100% Eastern Goldfields Majestic P25/2667 187Ha 8/08/2022 7/08/2026 100% Eastern Goldfields Majestic P25/2667 187Ha 8/08/2022 7/08/2026 100% Eastern Goldfields Majestic P25/2677 170Ha 24/03/2021 23/03/2025 100% Eastern Goldfields Majestic P25/2677 170Ha 24/03/2021 23/03/2025 100% Eastern Goldfields Majestic P25/2678 182Ha 8/08/2022 7/08/2026 100% Eastern Goldfields Majestic P25/2678 182Ha 8/08/2022 7/08/2026 100% Eastern Goldfields Majestic P25/2688 109Ha 8/08/2022 7/08/2026 100% Eastern Goldfields Majestic P25/2688 109Ha 13/04/2021 12/04/2025 100% transfer pending Eastern Goldfields Majestic P25/2688 109Ha 13/04/2021 12/04/2025 100% transfer pending Eastern Goldfields Majestic P25/2722 121Ha 5/08/2022 4/08/2026 100% Eastern Goldfields Majestic P25/2722 121Ha 5/08/2022 4/08/2026 100% Eastern Goldfields Majestic P26/4410 184Ha 7/02/2019 6/02/2027 100% Eastern Goldfields Majestic P26/4411 200Ha 7/02/2019 6/02/2027 100% Eastern Goldfields Majestic P26/4411 1200Ha 7/02/2019 6/02/2027 100% Eastern Goldfields Majestic P26/4413 177Ha 7/02/2019 6/02/2027 100% Eastern Goldfields Majestic P26/4413 177Ha 7/02/2019 6/02/2027 100% Eastern Goldfields Majestic P26/4413 184Ha 7/02/2019 6/02/2027 100% Eastern Goldfields Majestic P26/4413 177Ha 7/02/2019 6/02/2027 100% Eastern Goldfields Majestic P26/4418 184Ha 7/02/2019 6/02/2027 100% Eastern Goldfields Majestic P26/4418 184Ha 8/09/2022 7/09/2026 100% Eastern Goldfields Majestic P26/4419 146Ha 8/09/2027 7/09/2026 100% Eastern Goldfields Majestic P26/4419 146Ha 8/09/2027 7/09/2026 100% Eastern Goldfields Majestic P26/4419 188Ha 3/09/2022 7/09/2026 100% Eastern Goldfields Majestic P26/4419 188Ha 3/09/2022 7/09/2026 100% Eastern Goldfields Majestic P26 | | , | | | | | |
| Eastern Goldfields Majestic P25/2664 175Ha 8/08/2022 7/08/2026 100% Eastern Goldfields Majestic P25/2665 196Ha 8/08/2022 7/08/2026 100% Eastern Goldfields Majestic P25/2666 188Ha 8/08/2022 7/08/2026 100% Eastern Goldfields Majestic P25/2667 187Ha 8/08/2022 7/08/2026 100% Eastern Goldfields Majestic P25/2667 105Ha 8/08/2022 7/08/2026 100% Eastern Goldfields Majestic P25/2677 170Ha 24/03/2021 23/03/2025 100% Eastern Goldfields Majestic P25/2677 170Ha 24/03/2021 23/03/2025 100% Eastern Goldfields Majestic P25/2678 182Ha 8/08/2022 7/08/2026 100% Eastern Goldfields Majestic P25/2679 177Ha 8/08/2022 7/08/2026 100% Eastern Goldfields Majestic P25/2680 122Ha 22/03/2021 21/03/2025 100% Eastern Goldfields Majestic P25/2680 122Ha 22/03/2021 12/03/2025 100% Eastern Goldfields Majestic P25/2680 109Ha 13/04/2021 12/04/2025 100% transfer pending Eastern Goldfields Majestic P25/2722 121Ha 5/08/2022 4/08/2026 100% Eastern Goldfields Majestic P25/2722 121Ha 5/08/2022 4/08/2026 100% Eastern Goldfields Majestic P25/4411 200Ha 7/02/2019 6/02/2027 100% Eastern Goldfields Majestic P26/4411 200Ha 7/02/2019 6/02/2027 100% Eastern Goldfields Majestic P26/4411 137Ha 7/02/2019 6/02/2027 100% Eastern Goldfields Majestic P26/4413 173Ha 7/02/2019 6/02/2027 100% Eastern Goldfields Majestic P26/4413 188Ha 7/02/2019 6/02/2027 100% Eastern Goldfields Majestic P26/4413 188Ha 7/02/2019 6/02/2027 100% Eastern Goldfields Majestic P26/4413 184Ha 7/02/2019 6/02/2027 100% Eastern Goldfields Majestic P26/4413 184Ha 8/09/2022 7/09/2026 100% Eastern Goldfields Majestic P26/4419 146Ha 8/09/2022 7/09/2026 100% Eastern Goldfields Majestic P26/449 158Ha 8/09/2022 7/09/2026 100% Eastern Goldfields Majestic P26/4498 159Ha 5/02/2000 4/02/2024 100% Eastern Goldfields Majestic P26/4498 159Ha 5/02/ | | , | | | | | |
| Eastern Goldfields Majestic P25/2665 196Ha 8/08/2022 7/08/2026 100% Eastern Goldfields Majestic P25/2666 188Ha 8/08/2022 7/08/2026 100% Eastern Goldfields Majestic P25/2667 187Ha 8/08/2022 7/08/2026 100% Eastern Goldfields Majestic P25/2671 105Ha 8/08/2022 7/08/2026 100% Eastern Goldfields Majestic P25/2677 170Ha 24/03/2021 23/03/2025 100% Eastern Goldfields Majestic P25/2678 182Ha 8/08/2022 7/08/2026 100% Eastern Goldfields Majestic P25/2678 182Ha 8/08/2022 7/08/2026 100% Eastern Goldfields Majestic P25/2679 177Ha 8/08/2022 7/08/2026 100% Eastern Goldfields Majestic P25/2688 122Ha 22/03/2021 12/03/2025 100% Eastern Goldfields Majestic P25/2688 109Ha 13/04/2021 12/04/2025 100% transfer pending Eastern Goldfields Majestic P25/2721 93Ha 5/08/2022 4/08/2026 100% Eastern Goldfields Majestic P25/2721 93Ha 5/08/2022 4/08/2026 100% Eastern Goldfields Majestic P25/2721 121Ha 5/08/2022 4/08/2026 100% Eastern Goldfields Majestic P26/4410 184Ha 7/02/2019 6/02/2027 100% Eastern Goldfields Majestic P26/4411 200Ha 7/02/2019 6/02/2027 100% Eastern Goldfields Majestic P26/4411 173Ha 7/02/2019 6/02/2027 100% Eastern Goldfields Majestic P26/4414 186Ha 7/02/2019 6/02/2027 100% Eastern Goldfields Majestic P26/4414 186Ha 7/02/2019 6/02/2027 100% Eastern Goldfields Majestic P26/4414 186Ha 7/02/2019 6/02/2027 100% Eastern Goldfields Majestic P26/4417 178Ha 8/09/2022 7/09/2026 100% Eastern Goldfields Majestic P26/4417 178Ha 8/09/2022 7/09/2026 100% Eastern Goldfields Majestic P26/4418 184Ha 7/02/2019 6/02/2027 100% Eastern Goldfields Majestic P26/4417 178Ha 8/09/2022 7/09/2026 100% Eastern Goldfields Majestic P26/4419 157Ha 8/09/2022 7/09/2026 100% Eastern Goldfields Majestic P26/4498 157Ha 8/09/2022 | Eastern Goldfields | Majestic | P25/2663 | 190Ha | 8/08/2022 | 7/08/2026 | 100% |
| Eastern Goldfields Majestic P25/2666 188Ha 8/08/2022 7/08/2026 100% Eastern Goldfields Majestic P25/2667 187Ha 8/08/2022 7/08/2026 100% Eastern Goldfields Majestic P25/2671 105Ha 8/08/2022 7/08/2026 100% Eastern Goldfields Majestic P25/2671 170Ha 24/03/2021 23/03/2025 100% Eastern Goldfields Majestic P25/2678 182Ha 8/08/2022 7/08/2026 100% Eastern Goldfields Majestic P25/2679 177Ha 8/08/2022 7/08/2026 100% Eastern Goldfields Majestic P25/2679 177Ha 8/08/2022 7/08/2026 100% Eastern Goldfields Majestic P25/2680 122Ha 22/03/2021 21/03/2025 100% Eastern Goldfields Majestic P25/2680 122Ha 22/03/2021 21/03/2025 100% Eastern Goldfields Majestic P25/2680 122Ha 22/03/2021 21/03/2025 100% Eastern Goldfields Majestic P25/2721 93Ha 13/04/2021 12/04/2025 100% transfer pending Eastern Goldfields Majestic P25/2722 121Ha 5/08/2022 4/08/2026 100% Eastern Goldfields Majestic P26/4410 184Ha 7/02/2019 6/02/2027 100% Eastern Goldfields Majestic P26/4411 200Ha 7/02/2019 6/02/2027 100% Eastern Goldfields Majestic P26/4412 173Ha 7/02/2019 6/02/2027 100% Eastern Goldfields Majestic P26/4413 177Ha 7/02/2019 6/02/2027 100% Eastern Goldfields Majestic P26/4413 177Ha 7/02/2019 6/02/2027 100% Eastern Goldfields Majestic P26/4416 168Ha 7/02/2019 6/02/2027 100% Eastern Goldfields Majestic P26/4417 178Ha 8/09/2022 7/09/2026 100% Eastern Goldfields Majestic P26/4418 186Ha 7/02/2019 6/02/2027 100% Eastern Goldfields Majestic P26/4419 146Ha 8/09/2022 7/09/2026 100% Eastern Goldfields Majestic P26/4420 174Ha 8/09/2022 7/09/2026 100% Eastern Goldfields Majestic P26/4421 186Ha 3/02/2019 30/10/2027 100% Eastern Goldfields Majestic P26/4449 159Ha 23/08/2019 22/08/2027 100% Eastern Goldfields Majestic P26/4449 159Ha 23/08/2019 22/08/2027 100% Eastern Goldfields Majestic P26/4498 157Ha 5/02/2020 4/02/2024 100% Eastern Goldfields Majestic P26/4498 157Ha | Eastern Goldfields | Majestic | P25/2664 | 175Ha | 8/08/2022 | 7/08/2026 | 100% |
| Eastern Goldfields Majestic P25/2667 187Ha 8/08/2022 7/08/2026 100% Eastern Goldfields Majestic P25/2671 105Ha 8/08/2022 7/08/2026 100% Eastern Goldfields Majestic P25/2677 170Ha 24/03/2021 23/03/2025 100% Eastern Goldfields Majestic P25/2678 182Ha 8/08/2022 7/08/2026 100% Eastern Goldfields Majestic P25/2679 177Ha 8/08/2022 7/08/2026 100% Eastern Goldfields Majestic P25/2680 122Ha 22/03/2021 21/03/2025 100% Eastern Goldfields Majestic P25/2680 122Ha 13/04/2021 12/04/2025 100% transfer pending Eastern Goldfields Majestic P25/2721 93Ha 5/08/2022 4/08/2026 100% Eastern Goldfields Majestic P25/2722 121Ha 5/08/2022 4/08/2026 100% Eastern Goldfields Majestic P25/2722 121Ha 5/08/2022 4/08/2026 100% Eastern Goldfields Majestic P26/4410 184Ha 7/02/2019 6/02/2027 100% Eastern Goldfields Majestic P26/4411 200Ha 7/02/2019 6/02/2027 100% Eastern Goldfields Majestic P26/4411 120Ha 7/02/2019 6/02/2027 100% Eastern Goldfields Majestic P26/4413 177Ha 7/02/2019 6/02/2027 100% Eastern Goldfields Majestic P26/4413 177Ha 7/02/2019 6/02/2027 100% Eastern Goldfields Majestic P26/4414 186Ha 7/02/2019 6/02/2027 100% Eastern Goldfields Majestic P26/4414 186Ha 7/02/2019 6/02/2027 100% Eastern Goldfields Majestic P26/4415 184Ha 7/02/2019 6/02/2027 100% Eastern Goldfields Majestic P26/4416 168Ha 7/02/2019 6/02/2027 100% Eastern Goldfields Majestic P26/4417 178Ha 8/09/2022 7/09/2026 100% Eastern Goldfields Majestic P26/4418 184Ha 8/09/2022 7/09/2026 100% Eastern Goldfields Majestic P26/4419 146Ha 8/09/2022 7/09/2026 100% Eastern Goldfields Majestic P26/4420 174Ha 8/09/2022 7/09/2026 100% Eastern Goldfields Majestic P26/4421 186Ha 8/09/2022 7/09/2026 100% Eastern Goldfields Majestic P26/4421 186Ha 8/09/2022 7/09/2026 100% Eastern Goldfields Majestic P26/4421 186Ha 8/09/2022 7/09/2026 100% Eastern Goldfields Majestic P26/4449 159Ha 23/08/2019 22/08/2020 100% Eastern Goldfields Majestic P26/4498 157Ha 8/09/2022 7/09/2026 100% Eastern Goldfields Majestic P26/4498 157Ha 5/02/2020 4/02/2024 100% Eastern Goldfields Majestic P26/4498 157Ha 5/02/20 | | , | - | | | | |
| Eastern Goldfields Majestic P25/2671 105Ha 8/08/2022 7/08/2026 100% Eastern Goldfields Majestic P25/2677 170Ha 24/03/2021 23/03/2025 100% Eastern Goldfields Majestic P25/2678 182Ha 8/08/2022 7/08/2026 100% Eastern Goldfields Majestic P25/2680 122Ha 22/03/2021 21/03/2025 100% Eastern Goldfields Majestic P25/2680 122Ha 22/03/2021 21/03/2025 100% Eastern Goldfields Majestic P25/2688 109Ha 13/04/2021 12/04/2025 100% transfer pending Eastern Goldfields Majestic P25/2721 93Ha 5/08/2022 4/08/2026 100% Eastern Goldfields Majestic P25/2721 93Ha 5/08/2022 4/08/2026 100% Eastern Goldfields Majestic P25/2721 121Ha 5/08/2022 4/08/2026 100% Eastern Goldfields Majestic P26/4410 184Ha 7/02/2019 6/02/2027 100% Eastern Goldfields Majestic P26/4411 200Ha 7/02/2019 6/02/2027 100% Eastern Goldfields Majestic P26/4411 173Ha 7/02/2019 6/02/2027 100% Eastern Goldfields Majestic P26/4413 177Ha 7/02/2019 6/02/2027 100% Eastern Goldfields Majestic P26/4414 186Ha 7/02/2019 6/02/2027 100% Eastern Goldfields Majestic P26/4414 186Ha 7/02/2019 6/02/2027 100% Eastern Goldfields Majestic P26/4415 184Ha 7/02/2019 6/02/2027 100% Eastern Goldfields Majestic P26/4416 168Ha 7/02/2019 6/02/2027 100% Eastern Goldfields Majestic P26/4417 178Ha 8/09/2022 7/09/2026 100% Eastern Goldfields Majestic P26/4418 184Ha 8/09/2022 7/09/2026 100% Eastern Goldfields Majestic P26/4419 146Ha 8/09/2022 7/09/2026 100% Eastern Goldfields Majestic P26/4419 146Ha 8/09/2022 7/09/2026 100% Eastern Goldfields Majestic P26/4420 174Ha 8/09/2022 7/09/2026 100% Eastern Goldfields Majestic P26/4421 186Ha 12/03/2000 11/03/2024 100% Eastern Goldfields Majestic P26/4495 183Ha 5/02/2020 4/02/2024 100% Eastern Goldfields Majestic P26/4495 183Ha 5/02/2020 4/02/2024 100% Eastern Goldfields Majestic P26/4495 183Ha 5/02/2020 4/02/2024 100% Eastern Goldfields Majestic P26/4496 175Ha | | · | | | | | |
| Eastern Goldfields Majestic P25/2677 170Ha 24/03/2021 23/03/2025 100% Eastern Goldfields Majestic P25/2678 182Ha 8/08/2022 7/08/2026 100% Eastern Goldfields Majestic P25/2679 177Ha 8/08/2022 7/08/2026 100% Eastern Goldfields Majestic P25/2680 122Ha 22/03/2021 21/03/2025 100% Eastern Goldfields Majestic P25/2688 109Ha 13/04/2021 12/04/2025 100% transfer pending Eastern Goldfields Majestic P25/2721 93Ha 5/08/2022 4/08/2026 100% Eastern Goldfields Majestic P25/2722 121Ha 5/08/2022 4/08/2026 100% Eastern Goldfields Majestic P25/2722 121Ha 5/08/2022 4/08/2026 100% Eastern Goldfields Majestic P26/4410 184Ha 7/02/2019 6/02/2027 100% Eastern Goldfields Majestic P26/4411 200Ha 7/02/2019 6/02/2027 100% Eastern Goldfields Majestic P26/4412 173Ha 7/02/2019 6/02/2027 100% Eastern Goldfields Majestic P26/4413 177Ha 7/02/2019 6/02/2027 100% Eastern Goldfields Majestic P26/4413 177Ha 7/02/2019 6/02/2027 100% Eastern Goldfields Majestic P26/4413 177Ha 7/02/2019 6/02/2027 100% Eastern Goldfields Majestic P26/4414 186Ha 7/02/2019 6/02/2027 100% Eastern Goldfields Majestic P26/4415 184Ha 7/02/2019 6/02/2027 100% Eastern Goldfields Majestic P26/4415 184Ha 7/02/2019 6/02/2027 100% Eastern Goldfields Majestic P26/4417 178Ha 8/09/2022 7/09/2026 100% Eastern Goldfields Majestic P26/4419 146Ha 8/09/2022 7/09/2026 100% Eastern Goldfields Majestic P26/4419 146Ha 8/09/2022 7/09/2026 100% Eastern Goldfields Majestic P26/4420 174Ha 8/09/2022 7/09/2026 100% Eastern Goldfields Majestic P26/4421 186Ha 12/03/2020 11/03/2024 100% Eastern Goldfields Majestic P26/4420 174Ha 8/09/2022 7/09/2026 100% Eastern Goldfields Majestic P26/4421 186Ha 12/03/2020 11/03/2024 100% Eastern Goldfields Majestic P26/4421 186Ha 12/03/2020 11/03/2024 100% Eastern Goldfields Majestic P26/4439 159Ha 8/09/2022 7/09/2026 100% Eastern Goldfields Majestic P26/4494 159Ha 8/09/2022 7/09/2026 100% Eastern Goldfields Majestic P26/4498 159Ha 8/09/2022 7/09/2026 100% Eastern Goldfields Majestic P26/4498 159Ha 8/09/2022 7/09/2026 100% Eastern Goldfields Majestic P26/4498 159Ha 8/0 | | , | | | | | |
| Eastern Goldfields Majestic P25/2678 182Ha 8/08/2022 7/08/2026 100% Eastern Goldfields Majestic P25/2679 177Ha 8/08/2022 7/08/2026 100% Eastern Goldfields Majestic P25/2680 122Ha 22/03/2021 21/03/2025 100% Eastern Goldfields Majestic P25/2688 109Ha 13/04/2021 12/04/2025 100% Eastern Goldfields Majestic P25/2721 93Ha 5/08/2022 4/08/2026 100% Eastern Goldfields Majestic P25/2721 121Ha 5/08/2022 4/08/2026 100% Eastern Goldfields Majestic P25/2722 121Ha 5/08/2022 4/08/2026 100% Eastern Goldfields Majestic P26/4410 184Ha 7/02/2019 6/02/2027 100% Eastern Goldfields Majestic P26/4411 200Ha 7/02/2019 6/02/2027 100% Eastern Goldfields Majestic P26/4412 173Ha 7/02/2019 6/02/2027 100% Eastern Goldfields Majestic P26/4413 177Ha 7/02/2019 6/02/2027 100% Eastern Goldfields Majestic P26/4414 186Ha 7/02/2019 6/02/2027 100% Eastern Goldfields Majestic P26/4414 186Ha 7/02/2019 6/02/2027 100% Eastern Goldfields Majestic P26/4415 184Ha 7/02/2019 6/02/2027 100% Eastern Goldfields Majestic P26/4416 168Ha 7/02/2019 6/02/2027 100% Eastern Goldfields Majestic P26/4417 178Ha 8/09/2022 7/09/2026 100% Eastern Goldfields Majestic P26/4418 184Ha 8/09/2022 7/09/2026 100% Eastern Goldfields Majestic P26/4419 146Ha 8/09/2022 7/09/2026 100% Eastern Goldfields Majestic P26/4420 174Ha 8/09/2022 7/09/2026 100% Eastern Goldfields Majestic P26/4420 174Ha 8/09/2022 7/09/2026 100% Eastern Goldfields Majestic P26/4421 186Ha 12/03/2020 11/03/2024 100% Eastern Goldfields Majestic P26/4420 175Ha 8/09/2022 7/09/2026 100% Eastern Goldfields Majestic P26/4494 169Ha 8/09/2022 7/09/2026 100% Eastern Goldfields Majestic P26/4496 175Ha 5/02/2004 4/02/2024 100% Eastern Goldfields Majestic P26/4496 175Ha 5/02/2000 4/02/2024 100% Eastern Goldfields Majestic P26/4497 157Ha 5/02/2000 4/02/2024 100% E | | | | | | | |
| Eastern Goldfields Majestic P25/2679 177Ha 8/08/2022 7/08/2026 100% Eastern Goldfields Majestic P25/2680 122Ha 22/03/2021 21/03/2025 100% Eastern Goldfields Majestic P25/2688 109Ha 13/04/2021 12/04/2025 100% transfer pending Eastern Goldfields Majestic P25/2721 93Ha 5/08/2022 4/08/2026 100% Eastern Goldfields Majestic P25/2722 121Ha 5/08/2022 4/08/2026 100% Eastern Goldfields Majestic P26/4410 184Ha 7/02/2019 6/02/2027 100% Eastern Goldfields Majestic P26/4411 200Ha 7/02/2019 6/02/2027 100% Eastern Goldfields Majestic P26/4412 173Ha 7/02/2019 6/02/2027 100% Eastern Goldfields Majestic P26/4414 186Ha 7/02/2019 6/02/2027 100% Eastern Goldfields Majestic P26/4415 184Ha 7/02/2019 6/02/2027 </td <td></td> <td>•</td> <td></td> <td></td> <td></td> <td></td> <td></td> | | • | | | | | |
| Eastern Goldfields Majestic P25/2688 109Ha 13/04/2021 12/04/2025 100% transfer pending Eastern Goldfields Majestic P25/2721 93Ha 5/08/2022 4/08/2026 100% Eastern Goldfields Majestic P25/2722 121Ha 5/08/2022 4/08/2026 100% Eastern Goldfields Majestic P26/4410 184Ha 7/02/2019 6/02/2027 100% Eastern Goldfields Majestic P26/4411 200Ha 7/02/2019 6/02/2027 100% Eastern Goldfields Majestic P26/4412 173Ha 7/02/2019 6/02/2027 100% Eastern Goldfields Majestic P26/4413 177Ha 7/02/2019 6/02/2027 100% Eastern Goldfields Majestic P26/4414 186Ha 7/02/2019 6/02/2027 100% Eastern Goldfields Majestic P26/4415 184Ha 7/02/2019 6/02/2027 100% Eastern Goldfields Majestic P26/4416 168Ha 7/02/2019 6/02/2027 <td></td> <td>•</td> <td></td> <td></td> <td></td> <td></td> <td></td> | | • | | | | | |
| Eastern Goldfields Majestic P25/2721 93Ha 5/08/2022 4/08/2026 100% Eastern Goldfields Majestic P25/2722 121Ha 5/08/2022 4/08/2026 100% Eastern Goldfields Majestic P26/4410 184Ha 7/02/2019 6/02/2027 100% Eastern Goldfields Majestic P26/4411 200Ha 7/02/2019 6/02/2027 100% Eastern Goldfields Majestic P26/4412 173Ha 7/02/2019 6/02/2027 100% Eastern Goldfields Majestic P26/4413 177Ha 7/02/2019 6/02/2027 100% Eastern Goldfields Majestic P26/4414 186Ha 7/02/2019 6/02/2027 100% Eastern Goldfields Majestic P26/4415 184Ha 7/02/2019 6/02/2027 100% Eastern Goldfields Majestic P26/4416 168Ha 7/02/2019 6/02/2027 100% Eastern Goldfields Majestic P26/4417 178Ha 8/09/2022 7/09/2026 100%< | Eastern Goldfields | Majestic | P25/2680 | 122Ha | 22/03/2021 | 21/03/2025 | 100% |
| Eastern Goldfields Majestic P25/2722 121Ha 5/08/2022 4/08/2026 100% Eastern Goldfields Majestic P26/4410 184Ha 7/02/2019 6/02/2027 100% Eastern Goldfields Majestic P26/4411 200Ha 7/02/2019 6/02/2027 100% Eastern Goldfields Majestic P26/4412 173Ha 7/02/2019 6/02/2027 100% Eastern Goldfields Majestic P26/4413 177Ha 7/02/2019 6/02/2027 100% Eastern Goldfields Majestic P26/4414 186Ha 7/02/2019 6/02/2027 100% Eastern Goldfields Majestic P26/4415 184Ha 7/02/2019 6/02/2027 100% Eastern Goldfields Majestic P26/4416 168Ha 7/02/2019 6/02/2027 100% Eastern Goldfields Majestic P26/4417 178Ha 8/09/2022 7/09/2026 100% Eastern Goldfields Majestic P26/4418 184Ha 8/09/2022 7/09/2026 100% | Eastern Goldfields | Majestic | P25/2688 | 109Ha | 13/04/2021 | 12/04/2025 | 100% transfer pending |
| Eastern Goldfields Majestic P26/4410 184Ha 7/02/2019 6/02/2027 100% Eastern Goldfields Majestic P26/4411 200Ha 7/02/2019 6/02/2027 100% Eastern Goldfields Majestic P26/4412 173Ha 7/02/2019 6/02/2027 100% Eastern Goldfields Majestic P26/4413 177Ha 7/02/2019 6/02/2027 100% Eastern Goldfields Majestic P26/4414 186Ha 7/02/2019 6/02/2027 100% Eastern Goldfields Majestic P26/4415 184Ha 7/02/2019 6/02/2027 100% Eastern Goldfields Majestic P26/4416 168Ha 7/02/2019 6/02/2027 100% Eastern Goldfields Majestic P26/4417 178Ha 8/09/2022 7/09/2026 100% Eastern Goldfields Majestic P26/4418 184Ha 8/09/2022 7/09/2026 100% Eastern Goldfields Majestic P26/4421 186Ha 12/03/2020 11/03/2024 10 | | , | | | | | |
| Eastern Goldfields Majestic P26/4411 200Ha 7/02/2019 6/02/2027 100% Eastern Goldfields Majestic P26/4412 173Ha 7/02/2019 6/02/2027 100% Eastern Goldfields Majestic P26/4413 177Ha 7/02/2019 6/02/2027 100% Eastern Goldfields Majestic P26/4414 186Ha 7/02/2019 6/02/2027 100% Eastern Goldfields Majestic P26/4415 184Ha 7/02/2019 6/02/2027 100% Eastern Goldfields Majestic P26/4416 168Ha 7/02/2019 6/02/2027 100% Eastern Goldfields Majestic P26/4416 168Ha 7/02/2019 6/02/2027 100% Eastern Goldfields Majestic P26/4417 178Ha 8/09/2022 7/09/2026 100% Eastern Goldfields Majestic P26/4419 146Ha 8/09/2022 7/09/2026 100% Eastern Goldfields Majestic P26/4420 174Ha 8/09/2022 7/09/2026 100% | | , | | | | | |
| Eastern Goldfields Majestic P26/4412 173Ha 7/02/2019 6/02/2027 100% Eastern Goldfields Majestic P26/4413 177Ha 7/02/2019 6/02/2027 100% Eastern Goldfields Majestic P26/4414 186Ha 7/02/2019 6/02/2027 100% Eastern Goldfields Majestic P26/4415 184Ha 7/02/2019 6/02/2027 100% Eastern Goldfields Majestic P26/4416 168Ha 7/02/2019 6/02/2027 100% Eastern Goldfields Majestic P26/4417 178Ha 8/09/2022 7/09/2026 100% Eastern Goldfields Majestic P26/4418 184Ha 8/09/2022 7/09/2026 100% Eastern Goldfields Majestic P26/4419 146Ha 8/09/2022 7/09/2026 100% Eastern Goldfields Majestic P26/4421 186Ha 12/03/2020 11/03/2024 100% Eastern Goldfields Majestic P26/4422 199Ha 23/08/2019 22/08/2027 | | · | | | · · · · | | |
| Eastern Goldfields Majestic P26/4413 177Ha 7/02/2019 6/02/2027 100% Eastern Goldfields Majestic P26/4414 186Ha 7/02/2019 6/02/2027 100% Eastern Goldfields Majestic P26/4415 184Ha 7/02/2019 6/02/2027 100% Eastern Goldfields Majestic P26/4416 168Ha 7/02/2019 6/02/2027 100% Eastern Goldfields Majestic P26/4416 168Ha 7/02/2019 6/02/2027 100% Eastern Goldfields Majestic P26/4417 178Ha 8/09/2022 7/09/2026 100% Eastern Goldfields Majestic P26/4418 184Ha 8/09/2022 7/09/2026 100% Eastern Goldfields Majestic P26/4419 146Ha 8/09/2022 7/09/2026 100% Eastern Goldfields Majestic P26/4420 174Ha 8/09/2022 7/09/2026 100% Eastern Goldfields Majestic P26/4421 188Ha 31/0/2019 30/10/2027 100 | | - | | | | | |
| Eastern Goldfields Majestic P26/4414 186Ha 7/02/2019 6/02/2027 100% Eastern Goldfields Majestic P26/4415 184Ha 7/02/2019 6/02/2027 100% Eastern Goldfields Majestic P26/4416 168Ha 7/02/2019 6/02/2027 100% Eastern Goldfields Majestic P26/4417 178Ha 8/09/2022 7/09/2026 100% Eastern Goldfields Majestic P26/4418 184Ha 8/09/2022 7/09/2026 100% Eastern Goldfields Majestic P26/4419 146Ha 8/09/2022 7/09/2026 100% Eastern Goldfields Majestic P26/4420 174Ha 8/09/2022 7/09/2026 100% Eastern Goldfields Majestic P26/4421 186Ha 12/03/2020 11/03/2024 100% Eastern Goldfields Majestic P26/4442 199Ha 23/08/2019 22/08/2027 100% Eastern Goldfields Majestic P26/4490 188Ha 31/10/2019 30/10/2027 <t< td=""><td></td><td>,</td><td>-</td><td></td><td></td><td></td><td></td></t<> | | , | - | | | | |
| Eastern Goldfields Majestic P26/4415 184Ha 7/02/2019 6/02/2027 100% Eastern Goldfields Majestic P26/4416 168Ha 7/02/2019 6/02/2027 100% Eastern Goldfields Majestic P26/4417 178Ha 8/09/2022 7/09/2026 100% Eastern Goldfields Majestic P26/4418 184Ha 8/09/2022 7/09/2026 100% Eastern Goldfields Majestic P26/4419 146Ha 8/09/2022 7/09/2026 100% Eastern Goldfields Majestic P26/4420 174Ha 8/09/2022 7/09/2026 100% Eastern Goldfields Majestic P26/4421 186Ha 12/03/2020 11/03/2024 100% Eastern Goldfields Majestic P26/4422 199Ha 23/08/2019 22/08/2027 100% Eastern Goldfields Majestic P26/4440 188Ha 31/10/2019 30/10/2027 100% transfer pending Eastern Goldfields Majestic P26/4494 169Ha 8/09/2022 7/09/202 | | · · | | | | | |
| Eastern Goldfields Majestic P26/4417 178Ha 8/09/2022 7/09/2026 100% Eastern Goldfields Majestic P26/4418 184Ha 8/09/2022 7/09/2026 100% Eastern Goldfields Majestic P26/4419 146Ha 8/09/2022 7/09/2026 100% Eastern Goldfields Majestic P26/4420 174Ha 8/09/2022 7/09/2026 100% Eastern Goldfields Majestic P26/4421 186Ha 12/03/2020 11/03/2024 100% Eastern Goldfields Majestic P26/4422 199Ha 23/08/2019 22/08/2027 100% Eastern Goldfields Majestic P26/4440 188Ha 31/10/2019 30/10/2027 100% transfer pending Eastern Goldfields Majestic P26/4494 169Ha 8/09/2022 7/09/2026 100% Eastern Goldfields Majestic P26/4495 183Ha 5/02/2020 4/02/2024 100% Eastern Goldfields Majestic P26/4497 157Ha 5/02/2020 4/02/202 | | | | | | | |
| Eastern Goldfields Majestic P26/4418 184Ha 8/09/2022 7/09/2026 100% Eastern Goldfields Majestic P26/4419 146Ha 8/09/2022 7/09/2026 100% Eastern Goldfields Majestic P26/4420 174Ha 8/09/2022 7/09/2026 100% Eastern Goldfields Majestic P26/4421 186Ha 12/03/2020 11/03/2024 100% Eastern Goldfields Majestic P26/4422 199Ha 23/08/2019 22/08/2027 100% Eastern Goldfields Majestic P26/4470 188Ha 31/10/2019 30/10/2027 100% transfer pending Eastern Goldfields Majestic P26/4494 169Ha 8/09/2022 7/09/2026 100% Eastern Goldfields Majestic P26/4495 183Ha 5/02/2020 4/02/2024 100% Eastern Goldfields Majestic P26/4496 175Ha 5/02/2020 4/02/2024 100% Eastern Goldfields Majestic P26/4498 157Ha 5/02/2020 4/02/202 | Eastern Goldfields | Majestic | P26/4416 | 168Ha | 7/02/2019 | 6/02/2027 | 100% |
| Eastern Goldfields Majestic P26/4419 146Ha 8/09/2022 7/09/2026 100% Eastern Goldfields Majestic P26/4420 174Ha 8/09/2022 7/09/2026 100% Eastern Goldfields Majestic P26/4421 186Ha 12/03/2020 11/03/2024 100% Eastern Goldfields Majestic P26/4422 199Ha 23/08/2019 22/08/2027 100% Eastern Goldfields Majestic P26/4470 188Ha 31/10/2019 30/10/2027 100% transfer pending Eastern Goldfields Majestic P26/4494 169Ha 8/09/2022 7/09/2026 100% Eastern Goldfields Majestic P26/4495 183Ha 5/02/2020 4/02/2024 100% Eastern Goldfields Majestic P26/4496 175Ha 5/02/2020 4/02/2024 100% Eastern Goldfields Majestic P26/4498 157Ha 5/02/2020 4/02/2024 100% Eastern Goldfields Majestic P26/4498 157Ha 8/09/2022 7/09/202 | Eastern Goldfields | Majestic | P26/4417 | 178Ha | 8/09/2022 | 7/09/2026 | 100% |
| Eastern Goldfields Majestic P26/4420 174Ha 8/09/2022 7/09/2026 100% Eastern Goldfields Majestic P26/4421 186Ha 12/03/2020 11/03/2024 100% Eastern Goldfields Majestic P26/4422 199Ha 23/08/2019 22/08/2027 100% Eastern Goldfields Majestic P26/4470 188Ha 31/10/2019 30/10/2027 100% transfer pending Eastern Goldfields Majestic P26/4494 169Ha 8/09/2022 7/09/2026 100% Eastern Goldfields Majestic P26/4495 183Ha 5/02/2020 4/02/2024 100% Eastern Goldfields Majestic P26/4496 175Ha 5/02/2020 4/02/2024 100% Eastern Goldfields Majestic P26/4497 157Ha 5/02/2020 4/02/2024 100% Eastern Goldfields Majestic P26/4498 157Ha 5/02/2020 4/02/2024 100% Eastern Goldfields Majestic P26/4498 157Ha 8/09/2022 7/09/202 | | • | | | | | |
| Eastern Goldfields Majestic P26/4421 186Ha 12/03/2020 11/03/2024 100% Eastern Goldfields Majestic P26/4422 199Ha 23/08/2019 22/08/2027 100% Eastern Goldfields Majestic P26/4470 188Ha 31/10/2019 30/10/2027 100% transfer pending Eastern Goldfields Majestic P26/4494 169Ha 8/09/2022 7/09/2026 100% Eastern Goldfields Majestic P26/4495 183Ha 5/02/2020 4/02/2024 100% Eastern Goldfields Majestic P26/4496 175Ha 5/02/2020 4/02/2024 100% Eastern Goldfields Majestic P26/4497 157Ha 5/02/2020 4/02/2024 100% Eastern Goldfields Majestic P26/4498 157Ha 5/02/2020 4/02/2024 100% Eastern Goldfields Majestic P26/4498 157Ha 8/09/2022 7/09/2026 100% Murchison Youanmi E57/1221 8SB Pending granting | | | | | | | |
| Eastern Goldfields Majestic P26/4422 199Ha 23/08/2019 22/08/2027 100% Eastern Goldfields Majestic P26/4470 188Ha 31/10/2019 30/10/2027 100% transfer pending Eastern Goldfields Majestic P26/4494 169Ha 8/09/2022 7/09/2026 100% Eastern Goldfields Majestic P26/4495 183Ha 5/02/2020 4/02/2024 100% Eastern Goldfields Majestic P26/4496 175Ha 5/02/2020 4/02/2024 100% Eastern Goldfields Majestic P26/4497 157Ha 5/02/2020 4/02/2024 100% Eastern Goldfields Majestic P26/4498 157Ha 5/02/2020 4/02/2024 100% Eastern Goldfields Majestic P26/4498 157Ha 8/09/2022 7/09/2026 100% Murchison Youanmi E57/1221 8SB Pending granting Murchison Youanmi E57/1223 1SB Pending granting Murchison Youanmi <t< td=""><td></td><td>· ·</td><td></td><td></td><td></td><td></td><td></td></t<> | | · · | | | | | |
| Eastern Goldfields Majestic P26/4470 188Ha 31/10/2019 30/10/2027 100% transfer pending Eastern Goldfields Majestic P26/4494 169Ha 8/09/2022 7/09/2026 100% Eastern Goldfields Majestic P26/4495 183Ha 5/02/2020 4/02/2024 100% Eastern Goldfields Majestic P26/4496 175Ha 5/02/2020 4/02/2024 100% Eastern Goldfields Majestic P26/4497 157Ha 5/02/2020 4/02/2024 100% Eastern Goldfields Majestic P26/4498 157Ha 5/02/2020 4/02/2024 100% Eastern Goldfields Majestic P26/4498 157Ha 8/09/2022 7/09/2026 100% Murchison Youanmi E57/1221 8SB Pending granting Murchison Youanmi E57/1223 1SB Pending granting Murchison Youanmi E57/1262 8SB 3/07/2023 2/07/2028 100% transfer pending Eastern Goldfields Majestic <td></td> <td>· ·</td> <td>-</td> <td></td> <td></td> <td></td> <td></td> | | · · | - | | | | |
| Eastern Goldfields Majestic P26/4494 169Ha 8/09/2022 7/09/2026 100% Eastern Goldfields Majestic P26/4495 183Ha 5/02/2020 4/02/2024 100% Eastern Goldfields Majestic P26/4496 175Ha 5/02/2020 4/02/2024 100% Eastern Goldfields Majestic P26/4497 157Ha 5/02/2020 4/02/2024 100% Eastern Goldfields Majestic P26/4498 157Ha 5/02/2020 4/02/2024 100% Eastern Goldfields Majestic P26/4647 21Ha 8/09/2022 7/09/2026 100% Murchison Youanmi E57/1221 8SB Pending granting Murchison Youanmi E57/1223 1SB Pending granting Murchison Youanmi E57/1262 8SB 3/07/2023 2/07/2028 100% transfer pending Eastern Goldfields Majestic E57/1412 10SB Pending granting | | - | | | | | |
| Eastern Goldfields Majestic P26/4495 183Ha 5/02/2020 4/02/2024 100% Eastern Goldfields Majestic P26/4496 175Ha 5/02/2020 4/02/2024 100% Eastern Goldfields Majestic P26/4497 157Ha 5/02/2020 4/02/2024 100% Eastern Goldfields Majestic P26/4498 157Ha 5/02/2020 4/02/2024 100% Eastern Goldfields Majestic P26/4647 21Ha 8/09/2022 7/09/2026 100% Murchison Youanmi E57/1221 8SB Pending granting Murchison Youanmi E57/1222 1SB Pending granting Murchison Youanmi E57/1223 1SB Pending granting Murchison Youanmi E57/1262 8SB 3/07/2023 2/07/2028 100% transfer pending Eastern Goldfields Majestic E57/1412 10SB Pending granting | | • | | | | | |
| Eastern Goldfields Majestic P26/4497 157Ha 5/02/2020 4/02/2024 100% Eastern Goldfields Majestic P26/4498 157Ha 5/02/2020 4/02/2024 100% Eastern Goldfields Majestic P26/4647 21Ha 8/09/2022 7/09/2026 100% Murchison Youanmi E57/1221 8SB Pending granting Murchison Youanmi E57/1222 1SB Pending granting Murchison Youanmi E57/1223 1SB Pending granting Murchison Youanmi E57/1262 8SB 3/07/2023 2/07/2028 100% transfer pending Eastern Goldfields Majestic E57/1412 10SB Pending granting | Eastern Goldfields | • | | | | | |
| Eastern Goldfields Majestic P26/4498 157Ha 5/02/2020 4/02/2024 100% Eastern Goldfields Majestic P26/4647 21Ha 8/09/2022 7/09/2026 100% Murchison Youanmi E57/1221 8SB Pending granting Murchison Youanmi E57/1222 1SB Pending granting Murchison Youanmi E57/1223 1SB Pending granting Murchison Youanmi E57/1262 8SB 3/07/2023 2/07/2028 100% transfer pending Eastern Goldfields Majestic E57/1412 10SB Pending granting | Eastern Goldfields | Majestic | P26/4496 | 175Ha | | | 100% |
| Eastern Goldfields Majestic P26/4647 21Ha 8/09/2022 7/09/2026 100% Murchison Youanmi E57/1221 8SB Pending granting Murchison Youanmi E57/1222 1SB Pending granting Murchison Youanmi E57/1223 1SB Pending granting Murchison Youanmi E57/1262 8SB 3/07/2023 2/07/2028 100% transfer pending Eastern Goldfields Majestic E57/1412 10SB Pending granting | | | | | | | |
| Murchison Youanmi E57/1221 8SB Pending granting Murchison Youanmi E57/1222 1SB Pending granting Murchison Youanmi E57/1223 1SB Pending granting Murchison Youanmi E57/1262 8SB 3/07/2023 2/07/2028 100% transfer pending Eastern Goldfields Majestic E57/1412 10SB Pending granting | | | | | | | |
| Murchison Youanmi E57/1222 1SB Pending granting Murchison Youanmi E57/1223 1SB Pending granting Murchison Youanmi E57/1262 8SB 3/07/2023 2/07/2028 100% transfer pending Eastern Goldfields Majestic E57/1412 10SB Pending granting | | - | | | 8/09/2022 | 7/09/2026 | |
| Murchison Youanmi E57/1223 1SB Pending granting Murchison Youanmi E57/1262 8SB 3/07/2023 2/07/2028 100% transfer pending Eastern Goldfields Majestic E57/1412 10SB Pending granting | | | | | | | |
| MurchisonYouanmiE57/12628SB3/07/20232/07/2028100% transfer pendingEastern GoldfieldsMajesticE57/141210SBPending granting | | | | | | | |
| Eastern Goldfields Majestic E57/1412 10SB Pending granting | | | | | 3/07/2023 | 2/07/2028 | |
| | | | - | | .,, _020 | , , _020 | , , |
| Lastern Goldmenas Iviajestic Ivi25/0576 100Ha Peliuling grafitting | Eastern Goldfields | Majestic | M25/0378 | 186Ha | | | Pending granting |

Appendix 5B

Mining exploration entity or oil and gas exploration entity quarterly cash flow report

| Name of entity | |
|--------------------|-----------------------------------|
| ORANGE MINERALS NL | |
| ABN | Quarter ended ("current quarter") |
| 88 650 435 895 | 31 December 2023 |

| Con | solidated statement of cash flows | Current quarter \$A'000 | Year to date (6 months) \$A'000 |
|-----|------------------------------------------------|----------------------------|---------------------------------------|
| 1. | Cash flows from operating activities | | |
| 1.1 | Receipts from customers | | |
| 1.2 | Payments for | | |
| | (a) exploration & evaluation | (140) | (621) |
| | (b) development | - | - |
| | (c) production | - | - |
| | (d) staff costs | (76) | (174) |
| | (e) administration and corporate costs | (99) | (193) |
| 1.3 | Dividends received (see note 3) | - | - |
| 1.4 | Interest received | - | - |
| 1.5 | Interest and other costs of finance paid | - | - |
| 1.6 | Income taxes paid | - | - |
| 1.7 | Government grants and tax incentives | - | - |
| 1.8 | Other (GST Refund) | 39 | 71 |
| 1.9 | Net cash from / (used in) operating activities | (276) | (917) |

| 2. | Cash flows from investing activities | |
|-----|--------------------------------------|---|
| 2.1 | Payments to acquire or for: | |
| | (a) entities | - |
| | (b) tenements | - |
| | (c) property, plant and equipment | - |
| | (d) exploration & evaluation | - |
| | (e) investments | - |
| | (f) other non-current assets | - |

| Cons | solidated statement of cash flows | Current quarter \$A'000 | Year to date (6 months) \$A'000 |
|------|------------------------------------------------|----------------------------|---------------------------------------|
| 2.2 | Proceeds from the disposal of: | | |
| | (a) entities | - | - |
| | (b) tenements | - | - |
| | (c) property, plant and equipment | - | - |
| | (d) investments | - | - |
| | (e) other non-current assets | - | - |
| 2.3 | Cash flows from loans to other entities | - | - |
| 2.4 | Dividends received (see note 3) | - | - |
| 2.5 | Other (Interest Received) | 21 | 43 |
| 2.6 | Net cash from / (used in) investing activities | 21 | 43 |

| 3. | Cash flows from financing activities | | |
|------|-----------------------------------------------------------------------------------------|---|---|
| 3.1 | Proceeds from issues of equity securities (excluding convertible debt securities) | - | - |
| 3.2 | Proceeds from issue of convertible debt securities | - | - |
| 3.3 | Proceeds from exercise of options | - | - |
| 3.4 | Transaction costs related to issues of equity securities or convertible debt securities | - | - |
| 3.5 | Proceeds from borrowings | - | - |
| 3.6 | Repayment of borrowings | - | - |
| 3.7 | Transaction costs related to loans and borrowings | - | - |
| 3.8 | Dividends paid | - | - |
| 3.9 | Other (provide details if material) | - | - |
| 3.10 | Net cash from / (used in) financing activities | - | - |

| 4. | Net increase / (decrease) in cash and cash equivalents for the period | | |
|-----|-----------------------------------------------------------------------|-------|-------|
| 4.1 | Cash and cash equivalents at beginning of period | 2,242 | 2,861 |
| 4.2 | Net cash from / (used in) operating activities (item 1.9 above) | (276) | (917) |
| 4.3 | Net cash from / (used in) investing activities (item 2.6 above) | 21 | 43 |
| 4.4 | Net cash from / (used in) financing activities (item 3.10 above) | - | - |

| Con | solidated statement of cash flows | Current quarter \$A'000 | Year to date (6 months) \$A'000 |
|-----|---------------------------------------------------|----------------------------|---------------------------------------|
| 4.5 | Effect of movement in exchange rates on cash held | - | - |
| 4.6 | Cash and cash equivalents at end of period | 1,987 | 1,987 |

| 5. | Reconciliation of cash and cash equivalents at the end of the quarter (as shown in the consolidated statement of cash flows) to the related items in the accounts | Current quarter \$A'000 | Previous quarter \$A'000 |
|-----|-------------------------------------------------------------------------------------------------------------------------------------------------------------------|----------------------------|-----------------------------|
| 5.1 | Bank balances | 1,987 | 2,242 |
| 5.2 | Call deposits | - | - |
| 5.3 | Bank overdrafts | - | - |
| 5.4 | Other (provide details) | - | - |
| 5.5 | Cash and cash equivalents at end of quarter (should equal item 4.6 above) | 1,987 | 2,242 |

| 6. | Payments to related parties of the entity and their associates | Current quarter \$A'000 |
|-----|-----------------------------------------------------------------------------------------------------------------------|----------------------------|
| 6.1 | Aggregate amount of payments to related parties and their associates included in item 1 | 70 |
| 6.2 | Aggregate amount of payments to related parties and their associates included in item 2 | - |
| | if any amounts are shown in items 6.1 or 6.2, your quarterly activity report must includ ation for, such payments. | e a description of, and an |

| 7. | Financing facilities Note: the term "facility' includes all forms of financing arrangements available to the entity. Add notes as necessary for an understanding of the sources of finance available to the entity. | Total facility amount at quarter end \$A'000 | Amount drawn at quarter end \$A'000 | |
|-----|---------------------------------------------------------------------------------------------------------------------------------------------------------------------------------------------------------------------------------------------------------------------------------------------------------------------------------------------|-------------------------------------------------------|-------------------------------------------|--|
| 7.1 | Loan facilities | | - | |
| 7.2 | Credit standby arrangements | - | - | |
| 7.3 | Other (please specify) | - | _ | |
| 7.4 | Total financing facilities | - | - | |
| 7.5 | Unused financing facilities available at quarter end | | | |
| 7.6 | Include in the box below a description of each facility above, including the lender, interest rate, maturity date and whether it is secured or unsecured. If any additional financing facilities have been entered into or are proposed to be entered into after quarter end, include a note providing details of those facilities as well. | | | |
| | | | | |

| 8. | Estim | ated cash available for future operating activities | \$A'000 | | |
|-----|------------------------------------------------------------------------------------------------------------------------------------------------------------------------------------------------------------------------------|-----------------------------------------------------------------------------|---------|--|--|
| 8.1 | Net ca | sh from / (used in) operating activities (item 1.9) | (276) | | |
| 8.2 | | ents for exploration & evaluation classified as investing es) (item 2.1(d)) | - | | |
| 8.3 | Total r | elevant outgoings (item 8.1 + item 8.2) | (276) | | |
| 8.4 | Cash and cash equivalents at quarter end (item 4.6) | | 1,987 | | |
| 8.5 | Unused finance facilities available at quarter end (item 7.5) | | | | |
| 8.6 | Total available funding (item 8.4 + item 8.5) | | 1,987 | | |
| 8.7 | Estimated quarters of funding available (item 8.6 divided by item 8.3) | | 7.199 | | |
| | Note: if the entity has reported positive relevant outgoings (ie a net cash inflow) in item 8.3, answer item 8.7 as "N/A". Otherwise, a figure for the estimated quarters of funding available must be included in item 8.7. | | | | |
| 8.8 | If item 8.7 is less than 2 quarters, please provide answers to the following questions: | | | | |
| | 8.8.1 Does the entity expect that it will continue to have the current level of net operating cash flows for the time being and, if not, why not? | | | | |
| | Answer: | | | | |
| | 8.8.2 Has the entity taken any steps, or does it propose to take any steps, to raise further cash to fund its operations and, if so, what are those steps and how likely does it believe that they will be successful? | | | | |
| | Answe | r: | | | |

8.8.3 Does the entity expect to be able to continue its operations and to meet its business objectives and, if so, on what basis?

Answer:

Note: where item 8.7 is less than 2 quarters, all of questions 8.8.1, 8.8.2 and 8.8.3 above must be answered.

Compliance statement

- This statement has been prepared in accordance with accounting standards and policies which comply with Listing Rule 19.11A.
- 2 This statement gives a true and fair view of the matters disclosed.

Date:

30 January 2024

Authorised by: The Board of Orange Minerals NL

Notes

- 1. This quarterly cash flow report and the accompanying activity report provide a basis for informing the market about the entity's activities for the past quarter, how they have been financed and the effect this has had on its cash position. An entity that wishes to disclose additional information over and above the minimum required under the Listing Rules is encouraged to do so.
- 2. If this quarterly cash flow report has been prepared in accordance with Australian Accounting Standards, the definitions in, and provisions of, AASB 6: Exploration for and Evaluation of Mineral Resources and AASB 107: Statement of Cash Flows apply to this report. If this quarterly cash flow report has been prepared in accordance with other accounting standards agreed by ASX pursuant to Listing Rule 19.11A, the corresponding equivalent standards apply to this report.
- 3. Dividends received may be classified either as cash flows from operating activities or cash flows from investing activities, depending on the accounting policy of the entity.
- 4. If this report has been authorised for release to the market by your board of directors, you can insert here: "By the board". If it has been authorised for release to the market by a committee of your board of directors, you can insert here: "By the [name of board committee eg Audit and Risk Committee]". If it has been authorised for release to the market by a disclosure committee, you can insert here: "By the Disclosure Committee".
- 5. If this report has been authorised for release to the market by your board of directors and you wish to hold yourself out as complying with recommendation 4.2 of the ASX Corporate Governance Council's Corporate Governance Principles and Recommendations, the board should have received a declaration from its CEO and CFO that, in their opinion, the financial records of the entity have been properly maintained, that this report complies with the appropriate accounting standards and gives a true and fair view of the cash flows of the entity, and that their opinion has been formed on the basis of a sound system of risk management and internal control which is operating effectively.